Town of Greenville Housing Affordability Report, 2018



Final December 2019



Housing Affordability Report, 2018

Town of Greenville

December, 2019

Prepared by the East Central Wisconsin Regional Planning Commission

EAST CENTRAL WISCONSIN REGIONAL PLANNING COMMISSION

Martin Farrell, Chair Jeff Nooyen, Vice-Chair Eric Fowle, Secretary-Treasurer

COMMISSION MEMBERS

CALUMET COUNTY

Alice Connors Hope Karth Merlin Gentz Rick Jaeckels

FOND DU LAC COUNTY

Allen Buechel Martin Farrell Brenda Schneider Brian Kolstad Charles Hornung

MENOMINEE COUNTY

Ruth Winter Laure Pecore (Jeremy Johnson, Alt.) James Lowey

OUTAGAMIE COUNTY

Thomas Nelson
(Kara Homan, Alt.)
Daniel Rettler
Timothy Hanna
Jeff Nooyen
Michael Thomas
Kevin Sturn

SHAWANO COUNTY

Jerry Erdmann Thomas Kautza Chuck Dallas

WAUPACA COUNTY

Dick Koeppen James Nygaard Brian Smith DuWayne Federwitz

WAUSHARA COUNTY

Donna Kalata Larry Timm Neal Strehlow

WINNEBAGO COUNTY

Mark Harris Shiloh Ramos (David Albrecht, Alt.) Ernie Bellin Lori Palmeri Ken Robl Robert Schmeichel

EX-OFFICIO MEMBERS

Jill Michaelson, WisDOT Ronald McDonald, Valley Transit

ABSTRACT

TITLE: Town of Greenville Housing Affordability Report, 2018

CONTACT: Eric Fowle-Executive Director

AUTHORS: Eric Fowle-Executive Director

Kathy Thunes-Principal Planner

Kolin Erickson-Planner

Mike Zuege-GIS Coordinator

SUBJECT: Housing Affordability

DATE: December 2019

PLANNING AGENCY: East Central Wisconsin Regional Planning Commission

SOURCE OF COPIES: East Central Wisconsin Regional Planning Commission

400 Ahnaip Street, Suite 100

Menasha, WI 54952 (920) 751-4770 www.ecwrpc.org

In 2018, the Wisconsin State Legislature approved new legislation which requires communities of 10,000 population or more to provide an annual report related to housing in an effort to shed light and foster change on affordable housing issues across the state. Specifically, reference Wis. Stats. 66.10013 (Housing affordability report).

TABLE OF CONTENTS

EXECUTIVE SUMMARY	1
HOUSING AFFORDABILITY REPORT REQUIREMENTS	1
HOUSING AFFORDABILITY DATA & RESPONSES	
Undeveloped Parcels Zoned for Residential Development	
Undeveloped Parcels with Available Public Facilities/Services	
Plans & Regulations	4
Financial Impact of Plans & Regulations	6
MODIFICATION OF CONSTRUCTION & DEVELOPMENT REGULATIONS	7
Housing Demand	7
Housing Cost Burden	7
Reductions in Time and Cost	9
APPENDICES	
APPENDIX A: PARCEL ANALYSIS MAPS & TABLES	A-1
APPENDIX B: FUTURE LAND USE	B-1



HOUSING AFFORDABILITY REPORT

HOUSING AFFORDABILITY REPORT

EXECUTIVE SUMMARY

In 2018, the Wisconsin State Legislature approved new legislation which requires villages and cities of 10,000 population or more to provide two separate annual reports related to housing affordability and housing fees in an effort to shed light and foster change on affordable housing issues across the state. While the Town of Greenville does not meet the requirements of Wis. Stats. 66.10013, and does not need to complete the Housing Affordability report; it has however decided to participate in a regional effort. Therefore the Town of Greenville, along with 11 other communities in the region, elected to contract with the East Central Wisconsin Regional Planning Commission to prepare these reports. As such, a Housing Report Advisory Team was created so that input and feedback from all communities could be considered as the reports were prepared. Specifically, this document meets the requirements for Wis. Stats. 66.10013 (Housing affordability report).

HOUSING AFFORDABILITY REPORT REQUIREMENTS

Requirements of this report include the following elements:

- (1) In this section, "municipality" means a city or village with a population of 10,000 or more.
- (2) Not later than January 1, 2020, a municipality shall prepare a report of the municipality's implementation of the housing element of the municipality's comprehensive plan under s. 66.1001. The municipality shall update the report annually, not later than January 31. The report shall contain all of the following:
 - **a.** The number of subdivision plats, certified survey maps, condominium plats, and building permit applications approved in the prior year.
 - **b.** The total number of new residential dwelling units proposed in all subdivision plats, certified survey maps, condominium plats, and building permit applications that were approved by the municipality in the prior year.
 - **c.** A list and map of undeveloped parcels in the municipality that are zoned for residential development.
 - **d.** A list of all undeveloped parcels in the municipality that are suitable for, but not zoned for, residential development, including vacant sites and sites that have potential for redevelopment, and a description of the zoning requirements and availability of public facilities and services for each property.

- e. An analysis of the municipality's residential development regulations, such as land use controls, site improvement requirements, fees and land dedication requirements, and permit procedures. The analysis shall calculate the financial impact that each regulation has on the cost of each new subdivision. The analysis shall identify ways in which the municipality can modify its construction and development regulations, lot sizes, approval processes, and related fees. to do each of the following:
 - (1) Meet existing and forecasted housing demand, and;
 - (2) Reduce the time and cost necessary to approve and develop a new residential subdivision in the municipality by 20 percent.

HOUSING AFFORDABILITY DATA AND RESPONSES

Part 2A: The number of subdivision plats, certified survey maps, condominium plats, and building permit applications approved in the prior year (2018) for the Town of Greenville is illustrated in Table 1.

Table 1: Town of Greenville Approved Plats, CSM's and Building Permits, 2018

Subdivision Plats	Certified Survey Maps	Condominium Plats	Single Family Building Permits	2-Family Building Permits	Multi-family Building Permits	Mobile Home Building Permits
3	9	2	46	8	0	0

Part 2B: The total number of new residential dwelling units proposed in all subdivision plats, certified survey maps, condominium plats, and building permit applications that were approved by the municipality in the prior year (2018) for the Town of Greenville is illustrated in Table 2.

Table 2: Town of Greenville New Residential Dwelling Units Proposed and Approved within Plats and CSM's, 2018

	Proposed		Approved			
Residential Dwelling Units (Subdivision Plats)	Residential Dwelling Units (Certified Survey Map)	Residential Dwelling Units (Condominium Plats)	Single Family Building Units	2-Family Building Units	Multi-family Building Units	Mobile Home Building Units
128	6	74	46	16	0	0

Parts 2C/2D: A list and map of undeveloped parcels in the municipality that are zoned for residential development. A list of all undeveloped parcels in the municipality that are suitable for, but not zoned for, residential development, including vacant sites and sites that have potential for redevelopment, and a description of the zoning requirements and availability of public facilities and services for each property.

Maps for the Town of Greenville were developed using a variety of GIS data sources and are contained in Appendix A. From a process standpoint, these maps were developed using the following methodologies:

Undeveloped Parcels Zoned for Residential Development

- Map 1 was created by using current tax parcel data (circa Aug., 2019). A subset of "vacant" parcels was created by selecting all parcels which had no "improvement value" on the property.
- 2. Current zoning districts for the Town were overlaid on this subset of vacant parcels and additional parcels were removed as necessary (i.e. stormwater ponds, larger areas of institutional lands which have no development potential, etc.).
- 3. The final map illustrates vacant parcels that contain "residential" zoning and those that are "non-residential" (i.e. commercial, industrial, institutional, etc.) in nature.
- 4. Table 3 provides a listing of parcels along with additional property characteristics.

Undeveloped Parcels with Available Public Facilities/Services

Map 2 and its associated parcel table are contained in Appendix A and were created using the aforementioned data layers, plus the inclusion of municipal water and sewer line location data.

- Municipal sewer and water line data was obtained, typically with service lines being located in the road rights-of-way.
- 2. A 100-foot 'buffer' was applied to either side of these service lines.
- 3. Any of the vacant residential/non-residential zoned parcels which fell partly within this 100-foot buffer were selected to produce a map showing which undeveloped parcels have services available.

Part 2E: An analysis of the municipality's residential development regulations, such as land use controls, site improvement requirements, fees and land dedication requirements, and permit procedures. The analysis shall calculate the financial impact that each regulation has on the cost of each new subdivision. The analysis shall identify ways in which the municipality can modify its construction and development regulations, lot sizes, approval processes, and related fees to: 1) Meet existing and forecasted housing demand, and; 2) Reduce the time and cost

necessary to approve and develop a new residential subdivision in the municipality by 20 percent.

Plans and Regulations

The Town of Greenville has a number of plans, policies, regulations and fee/permit requirements which guide land use and matters pertaining to residential housing development.

The Town of Greenville's comprehensive plan, adopted in 2019 and includes a future land use map, dated July, 2019. The future land use map illustrates the preferred land use and sets forth the broad policy decisions regarding the location and types of housing that are envisioned in the future. This document is of primary importance in that it sets the tone for addressing affordable housing opportunities and guiding development decisions (Appendix B). This plan addresses many aspects of housing, including affordable housing and key aspects of the plan are shown in Table 5 below which were derived from a survey sent by East Central WI RPC to the Town.

Table 5: Town of Greenville Comprehensive Plan Summary, 2018

Question / Topic Regarding Comprehensive Plan	Response / Details
What year was your comprehensive plan adopted?	2019
Since its adoption, have amendments been made to the plan to accommodate residential development?	No
What year is next scheduled/planned 10-year update for the comprehensive plan?	2029
Were specific concerns about affordable housing brought up by your plan commission, business community or residents during the plan development process for your current comprehensive plan?	Yes
If yes, was affordable housing a community issue at that time, or was it alluded to as a future issue?	Yes
Were there any housing-related organizations or individuals involved in the development of the current comprehensive plan (or its housing element)?	Yes
Is there a dedicated municipal Committee responsible for implementing and monitoring all/portions of the housing element of the current comprehensive plan?	Yes

Question / Topic Regarding Comprehensive Plan	Response / Details
Does the housing element of the current comprehensive plan get referenced/reviewed formally during new housing development proposals (rezonings, platting, etc.)?	Yes
Is there dedicated municipal staff which lead, or assist, in the implementation and monitoring of the current comprehensive plan's housing element?	Yes
Are there existing non-profit organizations involved in the implementation of the current comprehensive plan's housing element?	No
Were existing zoning ordinances, subdivision regulations or other codes/ordinances significantly modified after the plan's adoption to better align with the housing element?	Updates in progress
Please list specific goal/objective/strategy/recommendation/action items within the housing element that have been implemented or addressed to any degree (including planned/pending implementation).	In progress with code updates
Are you a CDBG-Entitlement Community that has prepared an Impediments to Fair Housing study?	No
Have you completed other housing market or assessment studies?	No
What limiting factors are present which prevent your community from moving forward on further implementation of the current comprehensive plan's housing element? Please describe.	funding, perform studies; further planning

Additional plans, policies and regulations have been adopted by the Town to address residential housing including:

- Town of Greenville Zoning Ordinance (Chapter 320) outlines basic land use requirements, lot sizes and property setbacks.
- Town of Greenville Subdivision Control Ordinance (Chapter 270) which specifies site improvement requirements and land dedication requirements, if any.
- Town of Greenville Building Construction (Chapter 85) provides certain standards and requirements for buildings.
- Plan Review and Building Permit procedures have been adopted by the Town of Greenville and are reviewed periodically.
- Development Standards and Specifications for residential subdivisions are in place through the Subdivision Ordinance and Standards Specifications and Details. The developer is responsible for the entire initial cost of infrastructure including, but not limited to: roads, curb, gutter, stormwater, sewer and water mains. Once the infrastructure meets the standards, the community will take ownership and be responsible for future maintenance. While the construction of infrastructure is a major consideration in the overall cost of housing, this report has made no attempt to calculate these costs as they can vary greatly depending on size and density of the subdivision, as well as other geographic factors.
- Fees have been adopted for various activities related to housing development. These
 fees are outlined in detail in the accompanying Housing Fee Report. The Town of
 Greenville currently has several types of fees schedules published on its website which
 may apply to new housing development¹:

Financial Impact of Plans and Regulations

The financial impacts of local regulations are outlined in the <u>Town of Greenville Housing Fee</u> <u>Report (2018)</u>. Regulations enforced by federal and state government also contributed to the increase in costs for development, yet municipalities have no control over these regulations or the associated costs to enforce. Wisconsin has adopted a statewide uniform building code, which establishes standards for residential dwelling units. In addition, the requirements of NR216 have substantially increased the cost of stormwater management. Under NR216, municipalities are required to reduce stormwater runoff by implementing stormwater management programs. These programs include construction site pollutant control, post-construction stormwater management, etc. Furthermore, restrictive covenants imposed by developers may also add cost to development by setting architectural guidelines, types of exterior building materials, structural design or dictating the size of a dwelling unit.

_

¹ http://www.townofgreenville.com/2019%20FINAL-APPROVED%2020181218.pdf.

MODIFICATION OF CONSTRUCTION AND DEVELOPMENT REGULATIONS

This analysis identifies ways in which the municipality can modify its construction and development regulations, lot sizes, approval processes, and related fees in order to do each of the following: (1) Meet existing and forecasted housing demand, and; (2) Reduce the time and cost necessary to approve and develop a new residential subdivision in the municipality by 20 percent.

Housing Demand

Housing demand for the Town of Greenville has been calculated using accepted methodologies developed by the East Central Wisconsin Regional Planning Commission. In this case, two components were evaluated: a) forecasted housing and land use demands by unit type, and; b) existing housing cost burden.

Based on Wisconsin Department of Administration and U.S. Census data, Tables 6 and 7 illustrate the forecast household growth for the Town and the corresponding demands by housing unit type using existing land use density information.

Table 6: Town of Greenville Year 2040 Household Projections

Municipality	2010	2015	2020	2025	2030	2035	2040	Diff. 2010- 2040
Town of Greenville	3,631	4,033	4,568	5,072	5,571	5,992	6,328	2,697

Source: WDOA, Wisconsin Demographic Services Center, Vintage 2013 Population Projections

Table 7: Town of Greenville Year 2040 Projected Housing & Land Use Demands

Municipality	Adjusted Remaining Units Needed (2019-2040)			Deve	Development Density		Acres Needed		ed
	SF	2F	MF	SF	2F	MF	SF	2F	MF
Town of Greenville	1,744	88	102	1.22	2.44	12.82	1,427	36	8

Source: ECWRPC, 2019

Housing Cost Burden

Table 8 illustrates the current "Housing Cost Burden" for Town of Greenville households. For any particular household income category, the corresponding number which spent 30% or more of their income on housing costs is shown. In general, those with lower incomes are more burdened. However it is interesting to note that the Town of Greenville's numbers indicate that homeowners and renter overall are less cost burdened than the urbanized area average as a whole.

Table 8: Town of Greenville and Regional Housing Burden (2013-2017)

		Area Regional Total (Fox		,	
		hkosh & Fond du Lac)	T. Greenville		
Household Income & percent				% of Total	
spent on housing costs				(30% or	
	Totals	% of Total (30% or more)	Estimate	more)	
Total Owner-occupied					
housing units:	70,105	18%	3,582	12%	
Less than \$20,000:	4,419		112		
30 percent or more	3,905	88%	112	100%	
\$20,000 to \$34,999:	8,097		190		
30 percent or more	3,746	46%	102	54%	
\$35,000 to \$49,999:	8,674		159		
30 percent or more	2,473	29%	50	31%	
\$50,000 to \$74,999:	15,091		577		
30 percent or more	1,898	13%	145	25%	
\$75,000 or more:	33,444		2,536		
30 percent or more	807	2%	19	1%	
Zero or negative income	380	n/a	8	n/a	
Ü					
Total Renter-occupied					
housing units:	39,869	42%	546	22%	
Less than \$20,000:	10,699		114		
Less than 20 percent	176	2%	0	0%	
20 to 29 percent	809	8%	9	8%	
30 percent or more	9,714	91%	105	92%	
\$20,000 to \$34,999:	9,811		55		
Less than 20 percent	640	7%	38	69%	
20 to 29 percent	3,706	38%	0	0%	
30 percent or more	5,465	56%	17	31%	
\$35,000 to \$49,999:	6,751		168		
Less than 20 percent	2,187	32%	0	0%	
20 to 29 percent	3,462	51%	168	100%	
30 percent or more	1,102	16%	0	0%	
\$50,000 to \$74,999:	6,534		34		
Less than 20 percent	4,842	74%	22	65%	
20 to 29 percent	1,439	22%	12	35%	
30 percent or more	253	4%	0	0%	
\$75,000 or more:	4,868		164		
Less than 20 percent	4,600	94%	164	100%	
20 to 29 percent	238	5%	0	0%	
30 percent or more	30	1%	0	0%	
Zero or negative income	447	n/a	0	n/a	
No cash rent	759	n/a	11	n/a	

Source: 2013-2017 ACS 5-Year Estimates, B25106

Based on this information more affordable homes and rentals are needed within the Town, particularly for those with lower incomes. However, providing affordable housing involves more than reducing costs imposed by municipalities or revising local policies. Policies imposed by others and limited funding also affect housing affordability. The U.S. Department of Housing and Urban Development provides housing choice vouchers for very low-income families to reduce

the cost of housing. Yet, this program has not been expanded in years and does not supply a sufficient supply of vouchers to address housing affordability for renters. Other programs correspondingly provide assistance for low-income renters and homeowners but these programs likewise fall short of the needs. Banks and other financial institutions must also accept some of the responsibility since they must approve financing for affordable housing.

Reductions in Time and Cost

In order to reduce the time and cost necessary to approve and develop a new residential subdivision in the municipality by 20 percent, a number of things need to be taken into consideration.

- 1) Where exactly this burden should be placed? Should this burden be placed on the public sector entirely? Or should the private sector (homebuilders, realty professionals, etc.) share some of this burden? Housing style, design, size and materials choice make up a large portion of the cost of housing. When the development community places restrictive covenants on subdivisions, this inherently increases the costs for housing.
- 2) The cost of infrastructure and maintenance was not part of the state's requirement to analyze and include in this report yet is a critical factor for the costs associated with new housing development. Furthermore, state imposed levy limits further impact the municipalities' ability to maintain or construct new infrastructure.
- 3) Lastly, as noted in the Housing Fee Report, a number of additional costs are imposed by county, state or local entities (sanitary districts) for things such as plumbing plan reviews, utility assessments and the like. These items are not even considered in the statutory requirements for this report and not in the purview of the municipality to control.

The Town of Greenville could, of course, simply slash the costs of its various permits and fees by 20%, thereby reducing the amount of revenue generated (see Housing Fee Report). This revenue is used by the Town to fund the necessary services and safety inspections that are required by state law and/or are simply good practice. By cutting fees 20%, it is likely that the plan review, approval and permit issuance processes will take longer due to reduced staffing and capacity.

The Town could also reduce minimum lot sizes, but would this actually encourage smaller more affordable houses? Reducing parking requirements and street width could potentially reduce the cost to build and maintain infrastructure, making housing more affordable. The added benefit is that this would not only reduce infrastructure costs but would also reduce stormwater runoff from impervious surfaces. While the Town could make a number of changes, ultimately it is whether or not the development community takes advantage of changes in order to create more affordable homes. Taking this a step further, new models of housing development such as Cottage-Style developments or Accessory Dwelling Units (ADUs), or new public-private financing partnerships could be looked at as a way to further reduce housing costs.

Partnerships with non-profit organizations such as Habitat for Humanity have also proven successful.

Reductions in time could reduce costs; however, developers and the state also play a role in the process (cost) to approve a new residential subdivision. For example an incomplete application will necessitate additional time by the developer to submit further information. Plats must be approved following state statute 236, which clearly sets out procedures which must be followed by an entity approving a plat.

Greenville's policy is development pays for itself; the general tax payer should not be responsible for the development of a subdivision or permit costs for an individual lot. The fees have been established to cover the cost of doing development/business.

In 2017 Greenville hired a new Administrator. In 2018 Greenville hired its first Community and Economic Development Director and Public Works Director. In 2019 Greenville hired its first Community Development Specialist. Since then development policy has been evaluated and modifications made and are still being evaluated/modified. Below are modifications that have been made and modifications in process to create greater efficiencies and thereby reducing time and costs.

2018:

- 1) Developed a Development Review Team comprised of staff from all departments to create greater efficiencies in plan review and inspections.
- 2) Updated the development application review and approval process.
- 3) Initiated an update to its Comprehensive Plan.
- 4) Initiated an update to its Subdivision Ordinance
- 5) Initiated an update to its Standard Specifications and Details.
- 6) Initiated review of development fees.

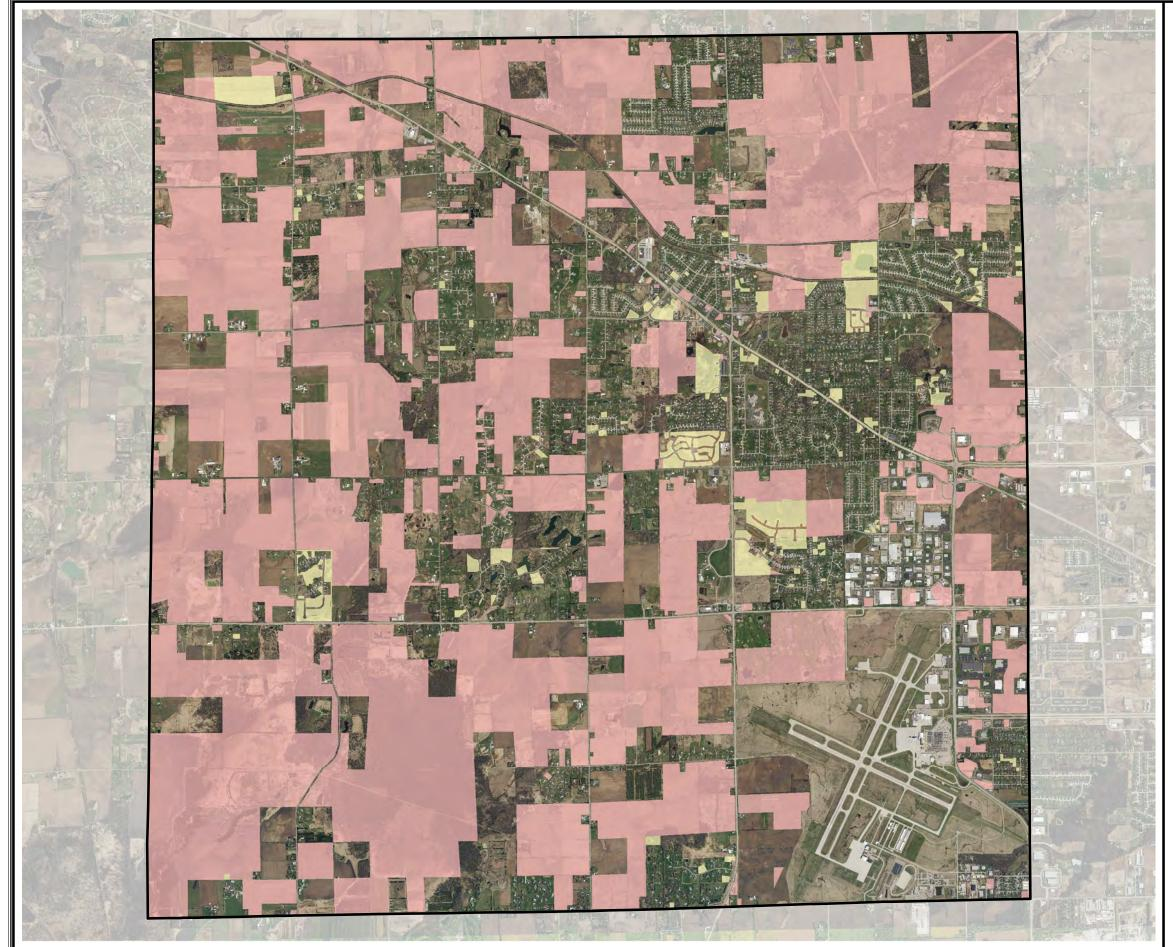
2019:

- 1) Adopted its 2040 Comprehensive Plan.
- 2) Adopted updates to its Subdivision Ordinance.
- 3) Adopted updates to its Standard Specifications and Details.
- 4) Initiated an update to its Zoning Ordinance.
- 5) Initiated development of a new permitting system.
- 6) Continued with review of development fees.





PARCEL ANALYSIS MAPS & TABLES

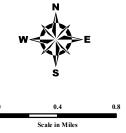


Map 1 Vacant Parcels with Residential & Non-Residential Zoning

Vacant Parcels 1,089

Zoned Residential (343)

Zoned Non-Residential (746)



Source:
Base data regional counties 2019
Parcel data - Wisconsin Land Information Program (WLIP). Version 5
Statewide Parcel Database (2019). Madison, WI: Wisconsin Department of Administration (DOA); Wisconsin State Cartographer's Office (SCO).
Available via web download site:
http://www.sco.wisc.edu/parcels/data. [June 30, 2019].

This data was created for use by the East Central Wisconsin Regional Planning Commission Geographic Information System. Any other use/application of this information is the responsibility of the user and such use/application is at their own risk. East Central Wisconsin Regional Planning Commission disclaims all liability regarding fitness of the information for any use other than for East Central Wisconsin Regional Planning Commission business.

PREPARED NOVEMBER 2019 BY:



MZ O:\2436_StatutoryHousingReports\mxd\Report_Vacant.mxd

			Zoning		
Parcel ID	Acreage	Zoning Code	Residential	Non-Residential	
110000100	29.93	AGD		General Agricultural District	
110000200	29.17	AGD		General Agricultural District	
110000400	4.66	AGD		General Agricultural District	
110000500	4.66	AGD		General Agricultural District	
110000600	4.66	AGD		General Agricultural District	
110000700	13.00	AGD		General Agricultural District	
110000800	7.00	AGD		General Agricultural District	
110000900	6.00	AGD		General Agricultural District	
110001000	40.00	AGD		General Agricultural District	
110001200	12.84	AGD		General Agricultural District	
110001400	15.14	AGD		General Agricultural District	
110001500	15.17	AGD		General Agricultural District	
110001600	20.00	AGD		General Agricultural District	
110001700	20.00	AGD		General Agricultural District	
110001900	20.00	AGD		General Agricultural District	
110002000	10.00	AGD		General Agricultural District	
110002100	5.00	AGD		General Agricultural District	
110002300	4.00	AGD		General Agricultural District	
110002400	4.00	AGD		General Agricultural District	
110002500	4.00	AGD		General Agricultural District	
110002600	2.50	AGD		General Agricultural District	
110002700	2.50	AGD		General Agricultural District	
110002800	10.00	AGD		General Agricultural District	
110002900	10.00	AGD		General Agricultural District	
110003000	5.00	AGD		General Agricultural District	
110003100	10.00	AGD		General Agricultural District	
110003200	5.00	AGD		General Agricultural District	
110003300	5.00	AGD		General Agricultural District	
110003301	5.00	AGD		General Agricultural District	
110003400	10.00	AGD		General Agricultural District	
110003500	2.50	AGD		General Agricultural District	
110003600	2.50	AGD		General Agricultural District	
110003700	5.00	AGD		General Agricultural District	
110003800	5.00	AGD		General Agricultural District	
110003900	5.00	AGD		General Agricultural District	
110004000	40.00	AGD		General Agricultural District	
110004100	8.00	AGD		General Agricultural District	
110004200	12.00	AGD		General Agricultural District	
110004300	17.90	AGD		General Agricultural District	
110004400	20.00	AGD		General Agricultural District	
110004600	10.00	AGD		General Agricultural District	
110004700	10.00	AGD		General Agricultural District	
110004800	20.00	AGD		General Agricultural District	
110004900	7.54	AGD		General Agricultural District	
110005100	20.00	AGD		General Agricultural District	
110005202	11.96	AGD		General Agricultural District	
110005500	18.25	AGD		General Agricultural District	
110005501	28.71	AGD		General Agricultural District	
110005600	40.00	AGD		General Agricultural District	
110007400	40.00	AGD		General Agricultural District	
110007500	40.00	AGD		General Agricultural District	

	Table 3: Vacant Parcels with Residential and Non-Residential Zoning						
Parcel ID	Acreage		Zoning				
Tarcerib	Acicage	Zoning Code	Residential	Non-Residential			
110007600	3.80	AGD		General Agricultural District			
110007601	32.41	AGD		General Agricultural District			
110007800	36.61	AGD		General Agricultural District			
110007900	20.00	AGD		General Agricultural District			
110007901	20.00	AGD		General Agricultural District			
110008000	18.75	AGD		General Agricultural District			
110008001	21.25	AGD		General Agricultural District			
110008100	20.00	AGD		General Agricultural District			
110008200	20.00	AGD		General Agricultural District			
110008300	40.00	AGD		General Agricultural District			
110008403	0.60	AGD		General Agricultural District			
110008404	0.52	AGD		General Agricultural District			
110008909	5.62	AGD		General Agricultural District			
110008914	4.06	AGD		General Agricultural District			
110008915	1.41	AGD		General Agricultural District			
110009400	13.27	AGD		General Agricultural District			
110009602	13.66	AGD		General Agricultural District			
110009700	9.00	AGD		General Agricultural District			
110009800	22.00	AGD		General Agricultural District			
110009900	8.49	AGD		General Agricultural District			
110010000	19.35	AGD		General Agricultural District			
110010001	13.65	AGD		General Agricultural District			
110010100	19.45	AGD		General Agricultural District			
110010101	13.55	AGD		General Agricultural District			
110010300	40.00	AGD		General Agricultural District			
110010501	20.00	AGD		General Agricultural District			
110010502	14.46	AGD		General Agricultural District			
110010600	2.71	AGD		General Agricultural District			
110010601	0.40	AGD		General Agricultural District			
110010900	4.41	AGD		General Agricultural District			
110010904	23.40	AGD		General Agricultural District			
110011400	14.15	AGD		General Agricultural District			
110011401	30.63	AGD		General Agricultural District			
110011600	0.94	AGD		General Agricultural District			
110011700	23.65	AGD		General Agricultural District			
110011900	20.00	AGD		General Agricultural District			
110012000	24.64	AGD		General Agricultural District			
110012200	0.48	AGD		General Agricultural District			
110012500	23.88	AGD		General Agricultural District			
110012600	33.63	AGD		General Agricultural District			
110012700	3.87	AGD		General Agricultural District			
110012800	30.00	AGD		General Agricultural District			
110012900	10.00	AGD		General Agricultural District			
110013000	8.40	AGD		General Agricultural District			
110013100	1.00	AGD		General Agricultural District			
110013200	8.13	AGD		General Agricultural District			
110013303	5.15	AGD		General Agricultural District			
110013400	9.13	AGD		General Agricultural District			
110013402	7.81	AGD		General Agricultural District			
110013403	1.36	AGD		General Agricultural District			
110013404	6.68	AGD		General Agricultural District			

		Vacant Parcels	Zoning		
Parcel ID	Acreage	Zoning Code	Residential	Non-Residential	
110013405	7.42	AGD		General Agricultural District	
110013600	3.06	AGD		General Agricultural District	
110013601	0.99	AGD		General Agricultural District	
110014100	1.47	AGD		General Agricultural District	
110014600	5.52	AGD		General Agricultural District	
110014800	20.00	AGD		General Agricultural District	
110014900	19.75	AGD		General Agricultural District	
110015000	0.10	AGD		General Agricultural District	
110015100	15.00	AGD		General Agricultural District	
110015200	12.00	AGD		General Agricultural District	
110015300	13.00	AGD		General Agricultural District	
110015400	20.00	AGD		General Agricultural District	
110015700	15.63	AGD		General Agricultural District	
110015800	14.33	AGD		General Agricultural District	
110015900	9.35	AGD		General Agricultural District	
110016300	21.21	AGD		General Agricultural District	
110016200	10.41	AGD		General Agricultural District	
110016300	0.18	AGD		General Agricultural District	
110016400	15.27	AGD		General Agricultural District	
110016500	11.00	AGD		General Agricultural District	
110016600	14.78	AGD		General Agricultural District	
110016700	6.12	AGD		General Agricultural District	
110016800	36.47	AGD		General Agricultural District	
110016900	27.38	AGD		General Agricultural District	
110017300	12.50	AGD		General Agricultural District	
110017301	8.19	AGD		General Agricultural District	
110017400	13.35	AGD		General Agricultural District	
110017402	7.42	AGD		General Agricultural District	
110017500	0.70	AGD		General Agricultural District	
110017600	33.49	AGD		General Agricultural District	
110017800	3.94	AGD		General Agricultural District	
110018000	6.56	AGD		General Agricultural District	
110018100	0.99	AGD		General Agricultural District	
110018200	1.22	AGD		General Agricultural District	
110018203	2.00	AGD		General Agricultural District	
110018301	1.50	AGD		General Agricultural District	
110018400	7.97	AGD		General Agricultural District	
110018501	5.01	AGD		General Agricultural District	
110018900	29.85	AGD		General Agricultural District	
110019000	9.42	AGD		General Agricultural District	
110019200	2.12	AGD		General Agricultural District	
110019304	5.11	AGD		General Agricultural District	
110019401	3.06	AGD		General Agricultural District	
110019606	15.20	AGD		General Agricultural District	
110020103	0.34	AGD		General Agricultural District	
110020300	19.00	AGD		General Agricultural District	
110020400	33.11	AGD		General Agricultural District	
110020500	20.00	AGD		General Agricultural District	
110020600	2.50	AGD		General Agricultural District	
110020601	15.40	AGD		General Agricultural District	
110020700	13.35	AGD		General Agricultural District	

		Zoning		
Parcel ID	Acreage	Zoning Code	Residential	Non-Residential
110020900	11.83	AGD		General Agricultural District
110021200	64.73	AGD		General Agricultural District
110021601	8.80	AGD		General Agricultural District
110021703	29.07	AGD		General Agricultural District
110021100	38.70	AGD		General Agricultural District
110022205	1.78	AGD		General Agricultural District
110022300	28.15	AGD		General Agricultural District
110022400	16.03	AGD		General Agricultural District
110022600	26.40	AGD		General Agricultural District
110022800	40.00	AGD		General Agricultural District
110022901	15.05	AGD		General Agricultural District
110023000	34.36	AGD		General Agricultural District
110023000	40.00	AGD		General Agricultural District
110023100	40.00	AGD		General Agricultural District
110023200	35.37	AGD		General Agricultural District
110023500	33.65	AGD		General Agricultural District
110023600	29.38	AGD		General Agricultural District
110023000	0.37	AGD		General Agricultural District
110023000	35.74	AGD		General Agricultural District
110023900	16.79	AGD		General Agricultural District
110024002	35.74	AGD		General Agricultural District
110024100	4.82	AGD		General Agricultural District
110024401	4.02	AGD		General Agricultural District
110024402	23.15	AGD		General Agricultural District
110024403	40.00	AGD		General Agricultural District
110024500	30.00	AGD		General Agricultural District
110024600	10.00	AGD		General Agricultural District
110024700	6.85	AGD		General Agricultural District
110025000	11.51	AGD		General Agricultural District
110025014	40.00	AGD		General Agricultural District
110025100	20.00	AGD		General Agricultural District
110025200	20.00	AGD		General Agricultural District
110025300	1.80	AGD		General Agricultural District
110025400	10.00	AGD		General Agricultural District
110025300	3.33	AGD		General Agricultural District
110025700				ž – – – – – – – – – – – – – – – – – – –
	19.46 6.67	AGD AGD		General Agricultural District General Agricultural District
110025900	20.00	AGD		Ŭ
110026000 110026100				General Agricultural District
	6.67	AGD		General Agricultural District
110026200	13.33	AGD		General Agricultural District
110026400	20.00	AGD		General Agricultural District
110026702	10.90	AGD		General Agricultural District
110026703	5.49	AGD		General Agricultural District
110026704	5.49	AGD		General Agricultural District
110026800	20.00	AGD		General Agricultural District
110026900	17.57	AGD		General Agricultural District
110027500	5.41	AGD		General Agricultural District
110027600	13.99	AGD		General Agricultural District
110027800	1.56	AGD		General Agricultural District
110027805	2.29	AGD		General Agricultural District
110027816	0.50	AGD		General Agricultural District

		Vacant Parcels with Residential and Non-Residential Zoning Zoning			
Parcel ID	Acreage	Zoning Code	Residential	Non-Residential	
110027817	0.60	AGD	Rootaonia	General Agricultural District	
110027824	1.44	AGD		General Agricultural District	
110027826	1.12	AGD		General Agricultural District	
110027827	1.56	AGD		General Agricultural District	
110027828	1.56	AGD		General Agricultural District	
110027903	5.28	AGD		General Agricultural District	
110027000	20.00	AGD		General Agricultural District	
110028100	4.89	AGD		General Agricultural District	
110028200	30.00	AGD		General Agricultural District	
110028300	40.00	AGD		General Agricultural District	
110028705	1.72	AGD		General Agricultural District	
110028800	40.00	AGD		General Agricultural District	
110028800	40.00	AGD		General Agricultural District	
110028900	36.71	AGD		General Agricultural District	
110029113	2.13	AGD		General Agricultural District	
110029202	6.35	AGD		General Agricultural District	
110029204	2.11	AGD		General Agricultural District	
110029300	0.89	AGD		General Agricultural District	
110029406	28.08	AGD		General Agricultural District	
110029500	24.33	AGD		General Agricultural District	
110029705	4.94	AGD		General Agricultural District	
110029900	38.35	AGD		General Agricultural District	
110030001	10.00	AGD		General Agricultural District	
110030100	4.00	AGD		General Agricultural District	
110030600	7.70	AGD		General Agricultural District	
110031510	5.50	AGD		General Agricultural District	
110035001	1.04	AGD		General Agricultural District	
110035600	5.00	AGD		General Agricultural District	
110035700	5.10	AGD		General Agricultural District	
110035800	6.36	AGD		General Agricultural District	
110035900	4.59	AGD		General Agricultural District	
110036000	4.95	AGD		General Agricultural District	
110036100	7.44	AGD		General Agricultural District	
110036200	7.44	AGD		General Agricultural District	
110036300	5.82	AGD		General Agricultural District	
110036400	6.67	AGD		General Agricultural District	
110036500	5.25	AGD		General Agricultural District	
110036600	5.25	AGD		General Agricultural District	
110036700	8.50	AGD		General Agricultural District	
110036800	5.00	AGD		General Agricultural District	
110036900	3.50	AGD		General Agricultural District	
110037000	10.00	AGD		General Agricultural District	
110037100	10.00	AGD		General Agricultural District	
110037200	10.00	AGD		General Agricultural District	
110037300	10.00	AGD		General Agricultural District	
110037400	40.00	AGD		General Agricultural District	
110037500	13.16	AGD		General Agricultural District	
110037501	13.16	AGD		General Agricultural District	
110037502	13.16	AGD		General Agricultural District	
110037601	0.57	AGD		General Agricultural District	
110037602	0.57	AGD		General Agricultural District	

		. 4510 0.	- acant i arcold	s with Residential and Non-Resi Zoning	
110037700	Parcel ID	Acreage	Zoning Code		Non Decidential
110037900	44000====	40.00		Kesidentiai	
110037903					
110038000 5.00 AGD General Agricultural District					
110038100 8.00 AGD General Agricultural District					
110038200 15.00 AGD General Agricultural District					
110038300					-
110038400 20.00 AGD General Agricultural District					<u> </u>
110040400 8.73 AGD General Agricultural District 110040707 22.82 AGD General Agricultural District 110040708 18.75 AGD General Agricultural District 110040704 2.22 AGD General Agricultural District 110040705 17.28 AGD General Agricultural District 110040705 17.28 AGD General Agricultural District 110041000 23.40 AGD General Agricultural District 110041000 23.40 AGD General Agricultural District 110041200 40.00 AGD General Agricultural District 110041300 30.38 AGD General Agricultural District 110041300 40.00 AGD General Agricultural District 110041300 40.00 AGD General Agricultural District 110041300 40.00 AGD General Agricultural District 110043302 4.76 AGD General Agricultural District 110043302 4.76 AGD General Agricultural District 110043302 4.76 AGD General Agricultural District 110043900 0.41 AGD General Agricultural District 110063900 0.41 AGD General Agricultural District 110061900 5.00 AGD General Agricultural District 110061900 5.00 AGD General Agricultural District 110061900 5.00 AGD General Agricultural District 110062000 5.00 AGD General Agricultural District 110063000 5.40 AGD General Agricultural District 110063000 5.40 AGD General Agricultural District 110064000 3.5.00 AGD General Agr					
110040507 22.82 AGD					<u> </u>
110040700					Ţ
110040704					<u> </u>
110040705					
110041000 23.40 AGD					
110041200					Ţ
110041300 30.38 AGD General Agricultural District 110041804 0.81 AGD General Agricultural District 110041800 40.00 AGD General Agricultural District 110042302 4.76 AGD General Agricultural District 110042302 4.76 AGD General Agricultural District 110043800 35.55 AGD General Agricultural District 110060900 0.41 AGD General Agricultural District 110061700 20.00 AGD General Agricultural District 110061800 10.00 AGD General Agricultural District 110061800 5.00 AGD General Agricultural District 110062900 5.00 AGD General Agricultural District 110062100 5.00 AGD General Agricultural District 110062200 5.00 AGD General Agricultural District 110062200 5.00 AGD General Agricultural District 110062300 10.00 AGD General Agricultural District 110062300 10.00 AGD General Agricultural District 110062803 0.91 AGD General Agricultural District 110062803 0.91 AGD General Agricultural District 110063800 5.40 AGD General Agricultural District 110063800 39.00 AGD General Agricultural District 110064402 4.00 AGD General Agricultural District 110064402 4.00 AGD General Agricultural District 110064402 4.00 AGD General Agricultural District 110064403 5.28 AGD General Agricultural District 110064403 5.28 AGD General Agricultural District 110064501 0.69 AGD General Agricultural District 110064502 5.28 AGD General Agricultural District 110064503 36.45 AGD General Agricultural District 110064503 36.45 AGD General Agricultural District 110064500 43.50 AGD General Agricultural District 110064501 4.60 General Agricultural District 110064501 4.60 General Agricultural District 110065500 2.00 AGD General Agricultural Dist					
110041804 0.81 AGD General Agricultural District 110041900 40.00 AGD General Agricultural District 110042302 4.76 AGD General Agricultural District 110043800 35.55 AGD General Agricultural District 110060900 0.41 AGD General Agricultural District 110060900 0.41 AGD General Agricultural District 110061700 20.00 AGD General Agricultural District 110061900 5.00 AGD General Agricultural District 110061900 5.00 AGD General Agricultural District 110062000 5.00 AGD General Agricultural District 110062000 5.00 AGD General Agricultural District 110062000 5.00 AGD General Agricultural District 11006200 5.00 AGD General Agricultural District 11006200 5.00 AGD General Agricultural District 110062300 10.00 AGD General Agricultural District 110062300 10.00 AGD General Agricultural District 110062800 25.57 AGD General Agricultural District 110062800 25.57 AGD General Agricultural District 110063000 5.40 AGD General Agricultural District 110063000 5.40 AGD General Agricultural District 110063000 39.00 AGD General Agricultural District 11006300 39.00 AGD General Agricultural District 11006300 39.00 AGD General Agricultural District 11006300 39.00 AGD General Agricultural District 110064400 1.00 AGD General Agricultural District 110064400 3.00 AGD General Agricultural District 110064401 3.00 AGD General Agricultural District 110064501 3.64 AGD General Agricultural District 110064501 3.64 AGD General Agricultural District 110064500 40.00 AGD General Agricultural District 110064500 40.00 AGD General Agricultural District 110065500 40.00 AGD General Agricultural District 110065500 40.00 AGD General Agricu					
110041900					
110042302					
110043800 35.55 AGD					<u> </u>
110060900					
110061700 20.00 AGD General Agricultural District	110043800		AGD		Ü
110061800	110060900		AGD		General Agricultural District
110061900 5.00 AGD General Agricultural District	110061700	20.00			General Agricultural District
110062000 5.00 AGD General Agricultural District 110062100 5.00 AGD General Agricultural District 110062200 5.00 AGD General Agricultural District 110062300 10.00 AGD General Agricultural District 110062800 25.57 AGD General Agricultural District 110062803 0.91 AGD General Agricultural District 110063000 5.40 AGD General Agricultural District 110063000 5.40 AGD General Agricultural District 110063000 39.00 AGD General Agricultural District 110064200 1.00 AGD General Agricultural District 110064200 1.00 AGD General Agricultural District 110064402 4.00 AGD General Agricultural District 110064403 5.28 AGD General Agricultural District 110064404 3.00 AGD General Agricultural District 110064501 0.69 AGD General Agricultural District 110064502 5.28 AGD General Agricultural District 110064503 36.45 AGD General Agricultural District 110064503 36.45 AGD General Agricultural District 110064501 2.98 AGD General Agricultural District 110064801 2.82 AGD General Agricultural District 110064801 2.82 AGD General Agricultural District 110065300 21.64 AGD General Agricultural District 110065300 21.64 AGD General Agricultural District 110065500 20.00 AGD General Agricultural District 110065700 40.00 AGD General Agricultural District 110065701 15.84 AGD General Agricultural District 110066110 1.21 AGD General Agricultural District 110066117 0.56 AGD General Ag	110061800	10.00	AGD		General Agricultural District
110062100 5.00 AGD General Agricultural District	110061900	5.00	AGD		General Agricultural District
110062200 5.00 AGD General Agricultural District	110062000	5.00	AGD		General Agricultural District
110062300 10.00 AGD General Agricultural District 110062800 25.57 AGD General Agricultural District 110062803 0.91 AGD General Agricultural District 110063000 5.40 AGD General Agricultural District 110064200 1.00 AGD General Agricultural District 110064200 1.00 AGD General Agricultural District 110064402 4.00 AGD General Agricultural District 110064403 5.28 AGD General Agricultural District 110064404 3.00 AGD General Agricultural District 110064501 0.69 AGD General Agricultural District 110064502 5.28 AGD General Agricultural District 110064503 36.45 AGD General Agricultural District 110064600 43.50 AGD General Agricultural District 110064812 2.98 AGD General Agricultural District 110064803 2.82 AGD General Agricultural District	110062100	5.00	AGD		General Agricultural District
110062800 25.57 AGD General Agricultural District 110062803 0.91 AGD General Agricultural District 110063000 5.40 AGD General Agricultural District 110063600 39.00 AGD General Agricultural District 110064200 1.00 AGD General Agricultural District 110064402 4.00 AGD General Agricultural District 110064403 5.28 AGD General Agricultural District 110064404 3.00 AGD General Agricultural District 110064501 0.69 AGD General Agricultural District 110064502 5.28 AGD General Agricultural District 110064503 36.45 AGD General Agricultural District 110064504 43.50 AGD General Agricultural District 110064503 36.45 AGD General Agricultural District 110064812 2.98 AGD General Agricultural District 110064813 2.82 AGD General Agricultural District	110062200		AGD		
110062803 0.91 AGD General Agricultural District 110063000 5.40 AGD General Agricultural District 110063600 39.00 AGD General Agricultural District 110064200 1.00 AGD General Agricultural District 110064402 4.00 AGD General Agricultural District 110064403 5.28 AGD General Agricultural District 110064404 3.00 AGD General Agricultural District 110064501 0.69 AGD General Agricultural District 110064502 5.28 AGD General Agricultural District 110064503 36.45 AGD General Agricultural District 110064500 43.50 AGD General Agricultural District 110064812 2.98 AGD General Agricultural District 110064813 2.82 AGD General Agricultural District 110065300 21.64 AGD General Agricultural District 110065500 20.00 AGD General Agricultural District	110062300	10.00	AGD		
110063000 5.40 AGD General Agricultural District 110063600 39.00 AGD General Agricultural District 110064200 1.00 AGD General Agricultural District 110064402 4.00 AGD General Agricultural District 110064403 5.28 AGD General Agricultural District 110064404 3.00 AGD General Agricultural District 110064501 0.69 AGD General Agricultural District 110064502 5.28 AGD General Agricultural District 110064503 36.45 AGD General Agricultural District 110064600 43.50 AGD General Agricultural District 110064801 2.98 AGD General Agricultural District 110064813 2.82 AGD General Agricultural District 110065300 21.64 AGD General Agricultural District 110065400 40.00 AGD General Agricultural District 110065500 20.00 AGD General Agricultural District <td>110062800</td> <td>25.57</td> <td>AGD</td> <td></td> <td>General Agricultural District</td>	110062800	25.57	AGD		General Agricultural District
110063600 39.00 AGD General Agricultural District 110064200 1.00 AGD General Agricultural District 110064402 4.00 AGD General Agricultural District 110064403 5.28 AGD General Agricultural District 110064404 3.00 AGD General Agricultural District 110064501 0.69 AGD General Agricultural District 110064502 5.28 AGD General Agricultural District 110064503 36.45 AGD General Agricultural District 110064600 43.50 AGD General Agricultural District 110064812 2.98 AGD General Agricultural District 110064813 2.82 AGD General Agricultural District 110065300 21.64 AGD General Agricultural District 110065400 40.00 AGD General Agricultural District 110065700 40.00 AGD General Agricultural District 110065801 35.33 AGD General Agricultural District <td>110062803</td> <td>0.91</td> <td>AGD</td> <td></td> <td>General Agricultural District</td>	110062803	0.91	AGD		General Agricultural District
110064200 1.00 AGD General Agricultural District 110064402 4.00 AGD General Agricultural District 110064403 5.28 AGD General Agricultural District 110064404 3.00 AGD General Agricultural District 110064501 0.69 AGD General Agricultural District 110064502 5.28 AGD General Agricultural District 110064503 36.45 AGD General Agricultural District 110064600 43.50 AGD General Agricultural District 110064812 2.98 AGD General Agricultural District 110064813 2.82 AGD General Agricultural District 110065300 21.64 AGD General Agricultural District 110065400 40.00 AGD General Agricultural District 110065700 40.00 AGD General Agricultural District 110065801 35.33 AGD General Agricultural District 110065901 15.84 AGD General Agricultural District <td>110063000</td> <td>5.40</td> <td>AGD</td> <td></td> <td>General Agricultural District</td>	110063000	5.40	AGD		General Agricultural District
110064402 4.00 AGD General Agricultural District 110064403 5.28 AGD General Agricultural District 110064404 3.00 AGD General Agricultural District 110064501 0.69 AGD General Agricultural District 110064502 5.28 AGD General Agricultural District 110064503 36.45 AGD General Agricultural District 110064600 43.50 AGD General Agricultural District 110064812 2.98 AGD General Agricultural District 110065300 21.64 AGD General Agricultural District 110065400 40.00 AGD General Agricultural District 110065500 20.00 AGD General Agricultural District 110065700 40.00 AGD General Agricultural District 110065801 35.33 AGD General Agricultural District 110065901 15.84 AGD General Agricultural District 110066110 1.21 AGD General Agricultural District </td <td>110063600</td> <td>39.00</td> <td>AGD</td> <td></td> <td>General Agricultural District</td>	110063600	39.00	AGD		General Agricultural District
110064403 5.28 AGD General Agricultural District 110064404 3.00 AGD General Agricultural District 110064501 0.69 AGD General Agricultural District 110064502 5.28 AGD General Agricultural District 110064503 36.45 AGD General Agricultural District 110064600 43.50 AGD General Agricultural District 110064812 2.98 AGD General Agricultural District 110064813 2.82 AGD General Agricultural District 110065300 21.64 AGD General Agricultural District 110065400 40.00 AGD General Agricultural District 110065700 40.00 AGD General Agricultural District 110065801 35.33 AGD General Agricultural District 110065901 15.84 AGD General Agricultural District 110066110 1.21 AGD General Agricultural District 110066117 0.56 AGD General Agricultural District <td>110064200</td> <td>1.00</td> <td>AGD</td> <td></td> <td>General Agricultural District</td>	110064200	1.00	AGD		General Agricultural District
110064404 3.00 AGD General Agricultural District 110064501 0.69 AGD General Agricultural District 110064502 5.28 AGD General Agricultural District 110064503 36.45 AGD General Agricultural District 110064600 43.50 AGD General Agricultural District 110064812 2.98 AGD General Agricultural District 110064813 2.82 AGD General Agricultural District 110065300 21.64 AGD General Agricultural District 110065400 40.00 AGD General Agricultural District 110065500 20.00 AGD General Agricultural District 110065700 40.00 AGD General Agricultural District 110065801 35.33 AGD General Agricultural District 110065901 15.84 AGD General Agricultural District 110066110 1.21 AGD General Agricultural District 110066117 0.56 AGD General Agricultural District </td <td>110064402</td> <td>4.00</td> <td>AGD</td> <td></td> <td>General Agricultural District</td>	110064402	4.00	AGD		General Agricultural District
110064501 0.69 AGD General Agricultural District 110064502 5.28 AGD General Agricultural District 110064503 36.45 AGD General Agricultural District 110064600 43.50 AGD General Agricultural District 110064812 2.98 AGD General Agricultural District 110064813 2.82 AGD General Agricultural District 110065300 21.64 AGD General Agricultural District 110065400 40.00 AGD General Agricultural District 110065500 20.00 AGD General Agricultural District 110065700 40.00 AGD General Agricultural District 110065801 35.33 AGD General Agricultural District 110065901 15.84 AGD General Agricultural District 110066110 1.21 AGD General Agricultural District 110066117 0.56 AGD General Agricultural District	110064403	5.28	AGD		General Agricultural District
110064502 5.28 AGD General Agricultural District 110064503 36.45 AGD General Agricultural District 110064600 43.50 AGD General Agricultural District 110064812 2.98 AGD General Agricultural District 110064813 2.82 AGD General Agricultural District 110065300 21.64 AGD General Agricultural District 110065400 40.00 AGD General Agricultural District 110065500 20.00 AGD General Agricultural District 110065700 40.00 AGD General Agricultural District 110065801 35.33 AGD General Agricultural District 110065901 15.84 AGD General Agricultural District 110066110 1.21 AGD General Agricultural District 110066117 0.56 AGD General Agricultural District	110064404	3.00	AGD		General Agricultural District
11006450336.45AGDGeneral Agricultural District11006460043.50AGDGeneral Agricultural District1100648122.98AGDGeneral Agricultural District1100648132.82AGDGeneral Agricultural District11006530021.64AGDGeneral Agricultural District11006540040.00AGDGeneral Agricultural District11006550020.00AGDGeneral Agricultural District11006570040.00AGDGeneral Agricultural District11006580135.33AGDGeneral Agricultural District11006590115.84AGDGeneral Agricultural District1100661101.21AGDGeneral Agricultural District1100661170.56AGDGeneral Agricultural District	110064501	0.69	AGD		General Agricultural District
110064600 43.50 AGD General Agricultural District 110064812 2.98 AGD General Agricultural District 110064813 2.82 AGD General Agricultural District 110065300 21.64 AGD General Agricultural District 110065400 40.00 AGD General Agricultural District 110065500 20.00 AGD General Agricultural District 110065700 40.00 AGD General Agricultural District 110065801 35.33 AGD General Agricultural District 110065901 15.84 AGD General Agricultural District 110066110 1.21 AGD General Agricultural District 110066117 0.56 AGD General Agricultural District	110064502	5.28	AGD		General Agricultural District
110064812 2.98 AGD General Agricultural District 110064813 2.82 AGD General Agricultural District 110065300 21.64 AGD General Agricultural District 110065400 40.00 AGD General Agricultural District 110065500 20.00 AGD General Agricultural District 110065700 40.00 AGD General Agricultural District 110065801 35.33 AGD General Agricultural District 110065901 15.84 AGD General Agricultural District 110066110 1.21 AGD General Agricultural District 110066117 0.56 AGD General Agricultural District	110064503	36.45	AGD		General Agricultural District
110064812 2.98 AGD General Agricultural District 110064813 2.82 AGD General Agricultural District 110065300 21.64 AGD General Agricultural District 110065400 40.00 AGD General Agricultural District 110065500 20.00 AGD General Agricultural District 110065700 40.00 AGD General Agricultural District 110065801 35.33 AGD General Agricultural District 110065901 15.84 AGD General Agricultural District 110066110 1.21 AGD General Agricultural District 110066117 0.56 AGD General Agricultural District	110064600	43.50	AGD		General Agricultural District
110064813 2.82 AGD General Agricultural District 110065300 21.64 AGD General Agricultural District 110065400 40.00 AGD General Agricultural District 110065500 20.00 AGD General Agricultural District 110065700 40.00 AGD General Agricultural District 110065801 35.33 AGD General Agricultural District 110065901 15.84 AGD General Agricultural District 110066110 1.21 AGD General Agricultural District 110066117 0.56 AGD General Agricultural District	110064812	2.98	AGD		
110065300 21.64 AGD General Agricultural District 110065400 40.00 AGD General Agricultural District 110065500 20.00 AGD General Agricultural District 110065700 40.00 AGD General Agricultural District 110065801 35.33 AGD General Agricultural District 110065901 15.84 AGD General Agricultural District 110066110 1.21 AGD General Agricultural District 110066117 0.56 AGD General Agricultural District	110064813		AGD		
110065400 40.00 AGD General Agricultural District 110065500 20.00 AGD General Agricultural District 110065700 40.00 AGD General Agricultural District 110065801 35.33 AGD General Agricultural District 110065901 15.84 AGD General Agricultural District 110066110 1.21 AGD General Agricultural District 110066117 0.56 AGD General Agricultural District	110065300	21.64			
110065500 20.00 AGD General Agricultural District 110065700 40.00 AGD General Agricultural District 110065801 35.33 AGD General Agricultural District 110065901 15.84 AGD General Agricultural District 110066110 1.21 AGD General Agricultural District 110066117 0.56 AGD General Agricultural District	110065400	40.00	AGD		<u> </u>
11006570040.00AGDGeneral Agricultural District11006580135.33AGDGeneral Agricultural District11006590115.84AGDGeneral Agricultural District1100661101.21AGDGeneral Agricultural District1100661170.56AGDGeneral Agricultural District	110065500				<u> </u>
110065801 35.33 AGD General Agricultural District 110065901 15.84 AGD General Agricultural District 110066110 1.21 AGD General Agricultural District 110066117 0.56 AGD General Agricultural District	110065700				
110065901 15.84 AGD General Agricultural District 110066110 1.21 AGD General Agricultural District 110066117 0.56 AGD General Agricultural District	110065801				<u> </u>
1100661101.21AGDGeneral Agricultural District1100661170.56AGDGeneral Agricultural District	110065901				<u> </u>
110066117 0.56 AGD General Agricultural District	110066110				Ü
<u> </u>	110066117				
	110066119				<u> </u>

		Vacant Parcels with Residential and Non-Residential Zoning Zoning			
Parcel ID	Acreage	Zoning Code	Residential	Non-Residential	
110066120	2.19	AGD		General Agricultural District	
110066300	20.00	AGD		General Agricultural District	
110066700	20.00	AGD		General Agricultural District	
110066900	10.85	AGD		General Agricultural District	
110066906	0.53	AGD		General Agricultural District	
110067100	2.66	AGD		General Agricultural District	
110067100	7.99	AGD		General Agricultural District	
110067301	2.81	AGD		General Agricultural District	
110067302	2.65	AGD		General Agricultural District	
110067303	1.13	AGD		General Agricultural District	
110067304	0.70	AGD		General Agricultural District	
110067500	32.00	AGD		General Agricultural District	
110067707	1.40	AGD		General Agricultural District	
110067708	0.79	AGD		General Agricultural District	
110067711	1.22	AGD		General Agricultural District	
110068000	50.00	AGD		General Agricultural District	
110068100	50.00	AGD		General Agricultural District	
110068400	40.00	AGD		General Agricultural District	
110068500	40.00	AGD		General Agricultural District	
110068600	39.20	AGD		General Agricultural District	
110069000	39.91	AGD		General Agricultural District	
110069203	2.48	AGD		General Agricultural District	
110069400	18.00	AGD		General Agricultural District	
110069500	20.00	AGD		General Agricultural District	
110069703	16.83	AGD		General Agricultural District	
110069704	7.63	AGD		General Agricultural District	
110069705	2.84	AGD		General Agricultural District	
110069707	0.32	AGD		General Agricultural District	
110070004	0.50	AGD		General Agricultural District	
110070008	31.52	AGD		General Agricultural District	
110070100	31.82	AGD		General Agricultural District	
110070200	16.00	AGD		General Agricultural District	
110070300	16.00	AGD		General Agricultural District	
110070400	37.00	AGD		General Agricultural District	
110070501	0.34	AGD		General Agricultural District	
110070700	37.31	AGD		General Agricultural District	
110070800	40.20	AGD		General Agricultural District	
110070900	38.00	AGD		General Agricultural District	
110071102	1.45	AGD		General Agricultural District	
110071103	2.25	AGD		General Agricultural District	
110071105	3.08	AGD		General Agricultural District	
110071400	36.61	AGD		General Agricultural District	
110071500	40.00	AGD		General Agricultural District	
110071600	40.00	AGD		General Agricultural District	
110071800	25.00	AGD		General Agricultural District	
110072000	37.50	AGD		General Agricultural District	
110072200	37.50	AGD		General Agricultural District	
110072300	2.50	AGD		General Agricultural District	
110072400	40.00	AGD		General Agricultural District	
110072500	35.85	AGD		General Agricultural District	
110072700	37.71	AGD		General Agricultural District	

		Zoning			
Parcel ID	Acreage	Zoning Code	Residential	Non-Residential	
110072800	39.18	AGD		General Agricultural District	
110072900	40.00	AGD		General Agricultural District	
110073100	20.00	AGD		General Agricultural District	
110073200	39.55	AGD		General Agricultural District	
110073301	27.19	AGD		General Agricultural District	
110073400	18.18	AGD		General Agricultural District	
110073600	19.00	AGD		General Agricultural District	
110073800	6.66	AGD		General Agricultural District	
110073900	33.34	AGD		General Agricultural District	
110074000	21.33	AGD		General Agricultural District	
110074300	17.39	AGD		General Agricultural District	
110074501	4.57	AGD		General Agricultural District	
110074503	5.12	AGD		General Agricultural District	
110074504	6.46	AGD		General Agricultural District	
110074600	9.70	AGD		General Agricultural District	
110074602	10.69	AGD		General Agricultural District	
110074603	5.60	AGD		General Agricultural District	
110074706	1.69	AGD		General Agricultural District	
110075900	22.00	AGD		General Agricultural District	
110076000	23.09	AGD		General Agricultural District	
110076001	15.83	AGD		General Agricultural District	
110076200	11.26	AGD		General Agricultural District	
110076201	59.04	AGD		General Agricultural District	
110076300	5.60	AGD		General Agricultural District	
110076400	40.00	AGD		General Agricultural District	
110077000	86.26	AGD		General Agricultural District	
110077201	7.34	AGD		General Agricultural District	
110077400	36.63	AGD		General Agricultural District	
110077401	3.37	AGD		General Agricultural District	
110077500	40.00	AGD		General Agricultural District	
110078001	2.37	AGD		General Agricultural District	
110078100	2.00	AGD		General Agricultural District	
110078303	2.73	AGD		General Agricultural District	
110078401	11.38	AGD		General Agricultural District	
110078505	0.76	AGD		General Agricultural District	
110079409	5.11	AGD		General Agricultural District	
110079900	0.37	AGD		General Agricultural District	
110080201	0.54	AGD		General Agricultural District	
110080202	2.24	AGD		General Agricultural District	
110080209	4.88	AGD		General Agricultural District	
110080504	2.98	AGD		General Agricultural District	
110080505	1.20	AGD		General Agricultural District	
110080509	2.92	AGD		General Agricultural District	
110080510	2.48	AGD		General Agricultural District	
110080511	18.20	AGD		General Agricultural District	
110080600	40.00	AGD		General Agricultural District	
110080700	35.01	AGD		General Agricultural District	
110080801	0.75	AGD		General Agricultural District	
110080900	10.27	AGD		General Agricultural District	
110081302	8.42	AGD		General Agricultural District	
110081303	5.39	AGD		General Agricultural District	
1 1000 1303	J.J3	AGD		General Agricultural District	

	i abic J.	Tacant i arceis	with Residential and Non-Resi Zoning	aomiai zomny
Parcel ID	Acreage	Zoning Code		Non Posidontial
440004400	40.00	Zoning Code	Residential	Non-Residential
110081400	19.28	AGD		General Agricultural District
110081401	0.25	AGD		General Agricultural District
110081500	8.74	AGD		General Agricultural District
110081800	40.00	AGD		General Agricultural District
110082200	40.00	AGD		General Agricultural District
110082300	36.57	AGD		General Agricultural District
110083300	40.00	AGD		General Agricultural District
110083500	4.00	AGD		General Agricultural District
110083600	1.35	AGD		General Agricultural District
110084102	1.01	AGD		General Agricultural District
110086702	8.92	AGD		General Agricultural District
110091800	14.79	AGD		General Agricultural District
110091900	24.60	AGD		General Agricultural District
110092000	15.00	AGD		General Agricultural District
110092100	25.00	AGD		General Agricultural District
110092400	9.83	AGD		General Agricultural District
110092500	11.31	AGD		General Agricultural District
110092800	36.80	AGD		General Agricultural District
110092900	10.00	AGD		General Agricultural District
110093000	18.50	AGD		General Agricultural District
110093100	11.50	AGD		General Agricultural District
110094000	1.68	AGD		General Agricultural District
110094200	38.18	AGD		General Agricultural District
110094300	10.00	AGD		General Agricultural District
110094400	30.00	AGD		General Agricultural District
110094500	8.83	AGD		General Agricultural District
110094700	25.10	AGD		General Agricultural District
110094702	1.00	AGD		General Agricultural District
110094801	35.95	AGD		General Agricultural District
110095500	20.00	AGD		General Agricultural District
110095700	16.00	AGD		General Agricultural District
110095800	4.00	AGD		General Agricultural District
110095900	40.00	AGD		General Agricultural District
110096000	40.00	AGD		General Agricultural District
110096100	40.00	AGD		General Agricultural District
110096200	38.49	AGD		General Agricultural District
110096401	0.30	AGD		General Agricultural District
110096410	6.27	AGD		General Agricultural District
110096700	32.50	AGD		General Agricultural District
110096800	7.50	AGD		General Agricultural District
110096900	12.50	AGD		General Agricultural District
110097100	11.98	AGD		General Agricultural District
110097700	40.00	AGD		General Agricultural District
110097800	40.00	AGD		General Agricultural District
110097900	33.41	AGD		General Agricultural District
110098100	20.53	AGD		General Agricultural District
110098200	12.07	AGD		General Agricultural District
110098204	1.20	AGD		General Agricultural District
110098207	1.89	AGD		General Agricultural District
110098300	23.50	AGD		General Agricultural District
110098500	40.00	AGD		General Agricultural District

		Zoning			
Parcel ID	Acreage	Zoning Code	Residential	Non-Residential	
110098600	20.00	AGD		General Agricultural District	
110098700	20.00	AGD		General Agricultural District	
110098800	10.00	AGD		General Agricultural District	
110098900	10.00	AGD		General Agricultural District	
110099000	10.00	AGD		General Agricultural District	
110099100	10.00	AGD		General Agricultural District	
110099200	5.00	AGD		General Agricultural District	
110099300	5.00	AGD		General Agricultural District	
110099400	6.00	AGD		General Agricultural District	
110099500	4.00	AGD		General Agricultural District	
110099600	13.33	AGD		General Agricultural District	
110099700	6.67	AGD		General Agricultural District	
110100100	20.00	AGD		General Agricultural District	
110100200	20.00	AGD		General Agricultural District	
110100300	27.88	AGD		General Agricultural District	
110100400	20.00	AGD		General Agricultural District	
110100500	18.00	AGD		General Agricultural District	
110100601	2.96	AGD		General Agricultural District	
110100700	2.00	AGD		General Agricultural District	
110100804	0.62	AGD		General Agricultural District	
110100901	35.94	AGD		General Agricultural District	
110101000	20.00	AGD		General Agricultural District	
110101100	20.00	AGD		General Agricultural District	
110101201	6.07	AGD		General Agricultural District	
110101300	20.00	AGD		General Agricultural District	
110101400	38.10	AGD		General Agricultural District	
110101600	1.34	AGD		General Agricultural District	
110101700	39.12	AGD		General Agricultural District	
110101800	12.00	AGD		General Agricultural District	
110101803	3.35	AGD		General Agricultural District	
110101804	3.01	AGD		General Agricultural District	
110102000	36.00	AGD		General Agricultural District	
110102001	4.00	AGD		General Agricultural District	
110102101	7.50	AGD		General Agricultural District	
110102300	20.00	AGD		General Agricultural District	
110102400	20.00	AGD		General Agricultural District	
110102600	10.00	AGD		General Agricultural District	
110102601	3.00	AGD		General Agricultural District	
110102700	5.00	AGD		General Agricultural District	
110102800	15.00	AGD		General Agricultural District	
110102900	12.00	AGD		General Agricultural District	
110103000	13.00	AGD		General Agricultural District	
110103100	10.00	AGD		General Agricultural District	
110103200	10.00	AGD		General Agricultural District	
110103300	20.00	AGD		General Agricultural District	
110103400	10.00	AGD		General Agricultural District	
110103500	5.00	AGD		General Agricultural District	
110103600	5.00	AGD		General Agricultural District	
110103700	10.00	AGD		General Agricultural District	
110103800	10.00	AGD		General Agricultural District	
110103900	10.00	AGD		General Agricultural District	
110103900	10.00	AGD		General Agricultural District	

		Vacant Parcels with Residential and Non-Residential Zoning Zoning			
Parcel ID	Acreage	Zoning Code	Residential	Non-Residential	
110104000	10.00	AGD		General Agricultural District	
110104100	20.00	AGD		General Agricultural District	
110104202	15.94	AGD		General Agricultural District	
110104400	40.00	AGD		General Agricultural District	
110104500	40.00	AGD		General Agricultural District	
110104600	2.50	AGD		General Agricultural District	
110104800	2.00	AGD		General Agricultural District	
110104900	54.90	AGD		General Agricultural District	
110105100	10.00	AGD		General Agricultural District	
110105400	40.00	AGD		General Agricultural District	
110105800	42.08	AGD		General Agricultural District	
110105900	14.38	AGD		General Agricultural District	
110105901	25.62	AGD		General Agricultural District	
110106000	40.00	AGD		General Agricultural District	
110106100	20.00	AGD		General Agricultural District	
110106200	20.00	AGD		General Agricultural District	
110106300	12.59	AGD		General Agricultural District	
110106400	27.41	AGD		General Agricultural District	
110106500	40.00	AGD		General Agricultural District	
110106600	40.00	AGD		General Agricultural District	
110106700	40.00	AGD		General Agricultural District	
110106800	40.00	AGD		General Agricultural District	
110107100	40.00	AGD		General Agricultural District	
110107100	42.50	AGD		General Agricultural District	
110107300	42.97	AGD		General Agricultural District	
110107400	40.00	AGD		General Agricultural District	
110107500	39.45	AGD		General Agricultural District	
110107501	0.55	AGD		General Agricultural District	
110107600	43.38	AGD		General Agricultural District	
110107700	43.79	AGD		General Agricultural District	
110108000	37.09	AGD		General Agricultural District	
110108200	18.86	AGD		General Agricultural District	
110108400	26.45	AGD		General Agricultural District	
110108403	1.04	AGD		General Agricultural District	
110108700	30.00	AGD		General Agricultural District	
110108800	10.00	AGD		General Agricultural District	
110108900	10.13	AGD		General Agricultural District	
110109000	9.87	AGD		General Agricultural District	
110109100	20.00	AGD		General Agricultural District	
110109200	20.00	AGD		General Agricultural District	
110109300	20.00	AGD		General Agricultural District	
110109400	13.33	AGD		General Agricultural District	
110109500	26.67	AGD		General Agricultural District	
110109600	10.00	AGD		General Agricultural District	
110109700	10.00	AGD		General Agricultural District	
110109800	20.00	AGD		General Agricultural District	
110109900	10.00	AGD		General Agricultural District	
110109901	30.00	AGD		General Agricultural District	
110110100	10.00	AGD		General Agricultural District	
110110200	9.64	AGD		General Agricultural District	
110110300	20.00	AGD		General Agricultural District	

		Vacant Parcels with Residential and Non-Residential Zoning Zoning			
Parcel ID	Acreage	Zoning Code	Residential	Non-Residential	
110110500	40.00	AGD	1100111111111	General Agricultural District	
110110700	40.00	AGD		General Agricultural District	
110110800	8.00	AGD		General Agricultural District	
110110801	6.00	AGD		General Agricultural District	
110110900	6.00	AGD		General Agricultural District	
110111000	10.00	AGD		General Agricultural District	
110111100	10.00	AGD		General Agricultural District	
1101111200	40.00	AGD		General Agricultural District	
110111400	20.00	AGD		General Agricultural District	
110111600	4.00	AGD		General Agricultural District	
110111700	4.00	AGD		General Agricultural District	
1101111800	4.00	AGD		General Agricultural District	
110111900	4.00	AGD		General Agricultural District	
110112000	4.00	AGD		General Agricultural District	
110112500	20.24	AGD		General Agricultural District	
110112501	20.24	AGD		General Agricultural District	
110112601	18.40	AGD		General Agricultural District	
110112601	18.40	AGD		General Agricultural District	
110112602	19.06	AGD		General Agricultural District	
110112602	19.06	AGD		General Agricultural District	
110112800	20.00	AGD		General Agricultural District	
110112900	15.00	AGD		General Agricultural District	
110113000	5.00	AGD		General Agricultural District	
110113200	20.00	AGD		General Agricultural District	
110113300	20.00	AGD		General Agricultural District	
110113600	19.51	AGD		General Agricultural District	
110114200	40.17	AGD		General Agricultural District	
110114300	40.18	AGD		General Agricultural District	
110114500	20.00	AGD		General Agricultural District	
110114800	34.75	AGD		General Agricultural District	
110115201	38.09	AGD		General Agricultural District	
110115300	40.00	AGD		General Agricultural District	
110115400		AGD		General Agricultural District	
110115700	35.90	AGD		General Agricultural District	
110115800	40.00	AGD		General Agricultural District	
110115900	20.00	AGD		General Agricultural District	
110116200	40.00	AGD		General Agricultural District	
110116300	17.50	AGD		General Agricultural District	
110117300	1.18	AGD		General Agricultural District	
110118300	19.09	AGD		General Agricultural District	
110118500	19.70	AGD		General Agricultural District	
110118700	15.26	AGD		General Agricultural District	
110119301	0.93	AGD		General Agricultural District	
110119600	3.00	AGD		General Agricultural District	
110121600	0.33	AGD		General Agricultural District	
110195400	0.00	AGD		General Agricultural District	
110216800	0.00	AGD		General Agricultural District	
110216900	0.00	AGD		General Agricultural District	
110217000	0.00	AGD		General Agricultural District	
110232400	0.00	AGD		General Agricultural District	
110266800	0.00	AGD		General Agricultural District	

		Vacant i arcoic	with Residential and Non-Resi Zoning	donida zomily
Parcel ID	Acreage	Zoning Code	Residential	Non-Residential
110269400	0.31	AGD	Residential	General Agricultural District
110209400	0.96	AGD		General Agricultural District
		AGD		<u> </u>
110291900	0.95			General Agricultural District
110292700	0.90	AGD		General Agricultural District
110293200	0.92	AGD		General Agricultural District
110293500	10.87	AGD		General Agricultural District
110293500	10.87	AGD		General Agricultural District
110293500	10.87	AGD		General Agricultural District
110293500	10.87	AGD		General Agricultural District
110293500	10.87	AGD		General Agricultural District
110321800	0.98	AGD		General Agricultural District
110321900	1.10	AGD		General Agricultural District
110325000	0.80	AGD		General Agricultural District
110325201	12.50	AGD		General Agricultural District
110325201	12.50	AGD		General Agricultural District
110325201	12.50	AGD		General Agricultural District
110325201	12.50	AGD		General Agricultural District
110325201	12.50	AGD		General Agricultural District
110325201	12.50	AGD		General Agricultural District
110325201	12.50	AGD		General Agricultural District
	10136.86	AGD Total		Garrara , igrio antara : 2 io anto
110043902	8.76	BP BP		Business Park District
110043902	40.00	BP		Business Park District
110044100	20.00	BP		Business Park District
110044100	20.00	BP		Business Park District
110044200	18.84	BP		Business Park District
110044300	0.15	BP		
110044423	0.15	BP BP		Business Park District
110044423	0.15			Business Park District
		BP		Business Park District
110045400	11.34	BP		Business Park District
110047700	18.84	BP		Business Park District
110047800	17.00	BP		Business Park District
110047900	20.00	BP		Business Park District
110048000	20.00	BP		Business Park District
110048100	9.25	BP		Business Park District
110048202	4.84	BP		Business Park District
110048300	10.00	BP		Business Park District
110352200	8.04	BP		Business Park District
110352301	0.92	BP		Business Park District
110352400	2.50	BP		Business Park District
110352401	2.04	BP		Business Park District
110352501	2.04	BP		Business Park District
110352600	3.23	BP		Business Park District
110352700	3.13	BP		Business Park District
110352800	3.13	BP		Business Park District
110352900	1.81	BP		Business Park District
110353000	5.07	BP		Business Park District
	251.23	BP Total		
110014207	6.82	GC		General Commercial District
	J.J_			General Commercial District

		Vacant Parcels with Residential and Non-Residential Zoning Zoning		
Parcel ID	Acreage	Zoning Code	Residential	Non-Residential
110014210	1.81	GC	Rooidontiai	General Commercial District
110014210	4.58	GC		General Commercial District
110019602	1.69	GC		General Commercial District
110019604	2.41	GC		General Commercial District
110019605	15.20	GC		General Commercial District
		GC		
110030801	1.19			General Commercial District
110032400	0.68	GC		General Commercial District
110033200	0.14	GC		General Commercial District
110033300	0.29	GC		General Commercial District
110033900	0.19	GC		General Commercial District
110035300	1.73	GC		General Commercial District
110035500	2.00	GC		General Commercial District
110046300	0.21	GC		General Commercial District
110047600	23.21	GC		General Commercial District
110047601	0.36	GC		General Commercial District
110047603	2.00	GC		General Commercial District
110047604	0.75	GC		General Commercial District
110050500	0.84	GC		General Commercial District
110060700	0.81	GC		General Commercial District
110061200	0.42	GC		General Commercial District
110084300	1.58	GC		General Commercial District
110084301	1.10	GC		General Commercial District
110085604	6.14	GC		General Commercial District
110085900	0.98	GC		General Commercial District
110085905	7.22	GC		General Commercial District
110085906	4.28	GC		General Commercial District
110086201	4.00	GC		General Commercial District
110086202	3.60	GC		General Commercial District
110087900	2.24	GC		General Commercial District
110088000	2.15	GC		General Commercial District
110091111	0.26	GC		General Commercial District
110091112	0.87	GC		General Commercial District
110091112	18.19	GC		General Commercial District
110124401	1.54	GC		General Commercial District
110176200	1.14	GC		General Commercial District
110176300	2.13	GC		General Commercial District
110176500	3.85	GC		General Commercial District
110176500	0.61	GC		General Commercial District
110179803	0.61	GC		
				General Commercial District
110239002	1.15	GC		General Commercial District
110239102	0.63	GC		General Commercial District
110239500	3.10	GC		General Commercial District
110278800	2.74	GC		General Commercial District
110278900	1.99	GC		General Commercial District
110281000	2.00	GC		General Commercial District
110281300	0.84	GC		General Commercial District
110281400	0.12	GC		General Commercial District
110357002	0.69	GC		General Commercial District
	146.08	GC Total		
110029201	1.71	IND		Industrial District

		Vacant i arcoic	with Residential and Non-Resi Zoning	dontal Eoming
Parcel ID	Acreage	Zoning Code	Residential	Non-Residential
110031200	0.84	IND	Residential	Industrial District
110031200	15.40	IND		Industrial District
110038601	1.37	IND		Industrial District
110030001	2.21	IND		Industrial District
110040902	2.21	IND		Industrial District
110040902	1.19	IND		Industrial District
110040904	6.40	IND		Industrial District
110042200	2.46	IND		Industrial District
110079901	39.66	IND		Industrial District
110088500	19.63	IND		Industrial District
110088600	12.86	IND		Industrial District
110088800	16.64	IND		Industrial District
110088000	13.31	IND		Industrial District
110089000	49.30	IND		Industrial District
110089101	5.52	IND		Industrial District
110089204	4.39	IND		Industrial District
110089203	7.73	IND		Industrial District
110091103	2.62	IND		Industrial District
110091108	2.65	IND		Industrial District
110203800	0.00	IND		Industrial District
110203800	6.71	IND		Industrial District
110232700	2.01	IND		Industrial District
110234000	1.81	IND		Industrial District
110240200	4.16	IND		Industrial District
110278000	5.85	IND		Industrial District
110279200	2.00	IND		Industrial District
110279403	3.86	IND		Industrial District
110279601	1.58	IND		Industrial District
110422900	2.09	IND		Industrial District
110423000	12.96	IND		Industrial District
110423100	2.06	IND		Industrial District
110423200	2.02	IND		Industrial District
	255.21	IND Total		
110120703		PC		Planned Commercial District
110120706	7.16	PC		Planned Commercial District
110175800	2.26	PC		Planned Commercial District
110175900	2.19	PC		Planned Commercial District
110176400	2.38	PC		Planned Commercial District
	17.04	PC Total		
110005906	0.41	R1	Single-Family Residential District	
110019900	51.96	R1	Single-Family Residential District	
110024902	2.48	R1	Single-Family Residential District	
110029700	0.14	R1	Single-Family Residential District	
110039400	0.19	R1	Single-Family Residential District	
110040106	7.69	R1	Single-Family Residential District	
110040600	0.76	R1	Single-Family Residential District	
110040602	30.48	R1	Single-Family Residential District	
110040910	0.41	R1	Single-Family Residential District	
110040911	0.33	R1	Single-Family Residential District	
110040912	0.51	R1	Single-Family Residential District	

Table 3: Vacant Parcels with Residential and Non-Residential Zoning

	Tuble Ci	Vacant Parcels with Residential and Non-Residential Zoning Zoning				
Parcel ID	Acreage	Zoning Code	Residential	Non-Residential		
110040913	0.48	R1	Single-Family Residential District	Non-Residential		
110040915	0.40	R1	Single-Family Residential District			
110040916	0.36	R1	Single-Family Residential District			
110040917	0.36	R1	Single-Family Residential District			
110040919	0.31	R1	Single-Family Residential District			
110040921	0.61	R1	Single-Family Residential District			
110040922	0.59	R1	Single-Family Residential District			
110040923	0.33	R1	Single-Family Residential District			
110040924	0.31	R1	Single-Family Residential District			
110040925	0.31	R1	Single-Family Residential District			
110040926	0.31	R1	Single-Family Residential District			
110040927	0.31	R1	Single-Family Residential District			
110040928	0.37	R1	Single-Family Residential District			
110040929	0.79	R1	Single-Family Residential District			
110040931	0.33	R1	Single-Family Residential District			
110040932	0.35	R1	Single-Family Residential District			
110040933	0.41	R1	Single-Family Residential District			
110040934	0.31	R1	Single-Family Residential District			
110040935	0.31	R1	Single-Family Residential District			
110040936	0.40	R1	Single-Family Residential District			
110040937	0.39	R1	Single-Family Residential District			
110040938	0.36	R1	Single-Family Residential District			
110040939	0.33	R1	Single-Family Residential District			
110040940	0.97	R1	Single-Family Residential District			
110040941	0.32	R1	Single-Family Residential District			
110040942	0.40	R1	Single-Family Residential District			
110040943	21.68	R1	Single-Family Residential District			
110049100	0.48	R1	Single-Family Residential District			
110049501	0.81	R1	Single-Family Residential District			
110051500	0.90	R1	Single-Family Residential District			
110052600	1.34	R1	Single-Family Residential District			
110052902	0.46	R1	Single-Family Residential District			
110053100	0.60	R1	Single-Family Residential District			
110054603		R1	Single-Family Residential District			
110057703	2.00	R1	Single-Family Residential District			
110057706	0.46	R1	Single-Family Residential District			
110058001	0.10	R1	Single-Family Residential District			
110058200	4.02	R1	Single-Family Residential District			
110058900	1.59	R1	Single-Family Residential District			
110059403	0.46	R1	Single-Family Residential District			
110062611 110064101	0.71	R1	Single-Family Residential District			
110064101	0.43	R1	Single-Family Residential District			
	0.45	R1 R1	Single-Family Residential District Single-Family Residential District			
110064103 110064104	0.52 0.45	R1	Single-Family Residential District Single-Family Residential District			
110064104	0.43	R1	Single-Family Residential District Single-Family Residential District			
110064105	0.43	R1	Single-Family Residential District Single-Family Residential District			
110064106	0.47	R1	Single-Family Residential District			
110064107	0.50	R1	Single-Family Residential District Single-Family Residential District			
110064108	0.55	R1	Single-Family Residential District			
		R1	Ŭ,			
110064110	0.50	K1	Single-Family Residential District			

	1 4 5 10 0 1	Vacant Parcels with Residential and Non-Residential Zoning Zoning		
Parcel ID	Acreage	Zoning Code Residential Non-Residential		
110064111	0.45	R1	Single-Family Residential District	Non-Residential
110064111	0.40	R1	Single-Family Residential District	
110064113	0.45	R1	Single-Family Residential District	
110064114	0.43	R1	Single-Family Residential District	
110064116	0.51	R1	Single-Family Residential District	
110064117	0.43	R1	Single-Family Residential District	
110064118	0.43	R1	Single-Family Residential District	
110064110	0.43	R1	Single-Family Residential District	
110064121	0.44	R1	Single-Family Residential District	
110064122	0.44	R1	Single-Family Residential District	
110064123	0.51	R1	Single-Family Residential District	
110064124	0.47	R1	Single-Family Residential District	
110064125	0.47	R1	Single-Family Residential District	
110064126	0.47	R1	Single-Family Residential District	
110064127	6.19	R1	Single-Family Residential District	
110064128	0.48	R1	Single-Family Residential District	
110064129	0.42	R1	Single-Family Residential District	
110064130	0.44	R1	Single-Family Residential District	
110064131	0.46	R1	Single-Family Residential District	
110064132	0.42	R1	Single-Family Residential District	
110064133	0.45	R1	Single-Family Residential District	
110064134	0.47	R1	Single-Family Residential District	
110064135	0.49	R1	Single-Family Residential District	
110064136	0.43	R1	Single-Family Residential District	
110064137	0.39	R1	Single-Family Residential District	
110064138	0.43	R1	Single-Family Residential District	
110064139	0.42	R1	Single-Family Residential District	
110064140	0.41	R1	Single-Family Residential District	
110064141	0.47	R1	Single-Family Residential District	
110064141	0.45	R1	Single-Family Residential District	
110064143	0.45	R1	Single-Family Residential District	
110064144	0.46	R1	Single-Family Residential District	
110064145		R1	Single-Family Residential District	
110064146	0.49	R1	Single-Family Residential District	
110064147	0.55	R1	Single-Family Residential District	
110064148	0.47	R1	Single-Family Residential District	
110064149	0.43	R1	Single-Family Residential District	
110064150	0.44	R1	Single-Family Residential District	
110064151	0.40	R1	Single-Family Residential District	
110064151	0.40	R1	Single-Family Residential District	
110064153	0.42	R1	Single-Family Residential District	
110064154	0.44	R1	Single-Family Residential District	
110064155	0.49	R1	Single-Family Residential District	
110064156	0.50	R1	Single-Family Residential District	
110064157	0.43	R1	Single-Family Residential District	
110064158	0.41	R1	Single-Family Residential District	
110064159	0.49	R1	Single-Family Residential District	
110064160	0.37	R1	Single-Family Residential District	
110064161	0.38	R1	Single-Family Residential District	
			· ·	
			ů ,	
110064161 110064162 110064163	0.38 0.37 0.38	R1 R1 R1	Single-Family Residential District Single-Family Residential District Single-Family Residential District	

Table 3: Vacant Parcels with Residential and Non-Residential Zoning

		Tuount i urooro	with Residential and Non-Residential Zoning	aontai Lonnig
Parcel ID	Acreage	Zoning Code	Residential	Non-Residential
110064164	0.41	R1	Single-Family Residential District	Non-Residential
110064165	0.49	R1	Single-Family Residential District	
110064166	0.49	R1	Single-Family Residential District	
110064167	0.38	R1	Single-Family Residential District	
110064167	0.38	R1	Single-Family Residential District	
110064169	0.43	R1	Single-Family Residential District	
110064170	0.39	R1	Single-Family Residential District	
110064171	0.55	R1	Single-Family Residential District	
110064172	0.39	R1	Single-Family Residential District	
110064173	0.39	R1	Single-Family Residential District	
110064174	0.39	R1	Single-Family Residential District	
110064175	0.39	R1	Single-Family Residential District	
110064176	0.39	R1	Single-Family Residential District	
110064177	0.42	R1	Single-Family Residential District	
110064178	0.51	R1	Single-Family Residential District	
110064179	4.19	R1	Single-Family Residential District	
110076600	26.41	R1	Single-Family Residential District	
110076600	26.41	R1	Single-Family Residential District	
110076600	26.41	R1	Single-Family Residential District	
110076600	26.41	R1	Single-Family Residential District	
110076600	26.41	R1	Single-Family Residential District	
110076600	26.41	R1	Single-Family Residential District	
110076600	26.41	R1	Single-Family Residential District	
110076600	26.41	R1	Single-Family Residential District	
110076600	26.41	R1	Single-Family Residential District	
110076600	26.41	R1	Single-Family Residential District	
110076600	26.41	R1	Single-Family Residential District	
110076600	26.41	R1	Single-Family Residential District	
110076600	26.41	R1	Single-Family Residential District	
110076600	26.41	R1	Single-Family Residential District	
110076600	26.41	R1	Single-Family Residential District	
110076600	26.41	R1	Single-Family Residential District	
110076600	26.41	R1	Single-Family Residential District	
110076600	26.41	R1	Single-Family Residential District	
110076600	26.41	R1	Single-Family Residential District	
110076600	26.41	R1	Single-Family Residential District	
110076600	26.41	R1	Single-Family Residential District	
110076600	26.41	R1	Single-Family Residential District	
110076600	26.41	R1	Single-Family Residential District	
110076600	26.41	R1	Single-Family Residential District	
110076600	26.41	R1	Single-Family Residential District	
110079007	8.91	R1	Single-Family Residential District	
110079014 110079015	1.85 1.85	R1 R1	Single-Family Residential District Single-Family Residential District	
110079015	5.06	R1	Single-Family Residential District Single-Family Residential District	
110079102	0.34	R1	Single-Family Residential District Single-Family Residential District	
110079300	0.34	R1	Single-Family Residential District Single-Family Residential District	
110080000	2.08	R1	Single-Family Residential District	
110080002	4.00	R1	Single-Family Residential District Single-Family Residential District	
110083600	1.35	R1	Single-Family Residential District	
			Ŭ,	
110083804	35.11	R1	Single-Family Residential District	

Table 3: Vacant Parcels with Residential and Non-Residential Zoning

		Tuount i uroono	with Residential and Non-Residential Zoning	aontan zonnig
Parcel ID	Acreage	Zoning Code	Residential	Non-Residential
110083804	35.11	R1	Single-Family Residential District	11011 11001d011tld1
110083805	25.83	R1	Single-Family Residential District	
110083805	25.83	R1	Single-Family Residential District	
110083805	25.83	R1	Single-Family Residential District	
110083805	25.83	R1	Single-Family Residential District	
110083805	25.83	R1	Single-Family Residential District	
110083805	25.83	R1	Single-Family Residential District	
110083805	25.83	R1	Single-Family Residential District	
110083805	25.83	R1	Single-Family Residential District	
110083805	25.83	R1	Single-Family Residential District	
110083805	25.83	R1	Single-Family Residential District	
110083805	25.83	R1	Single-Family Residential District	
110083805	25.83	R1	Single-Family Residential District	
110083805	25.83	R1	Single-Family Residential District	
110083805	25.83	R1	Single-Family Residential District	
110083805	25.83	R1	Single-Family Residential District	
110083805	25.83	R1	Single-Family Residential District	
110083805	25.83	R1	Single-Family Residential District	
110083805	25.83	R1	Single-Family Residential District	
110083805	25.83	R1	Single-Family Residential District	
110083805	25.83	R1	Single-Family Residential District	
110083805	25.83	R1	Single-Family Residential District	
110083805	25.83	R1	Single-Family Residential District	
110083805	25.83	R1	Single-Family Residential District	
110083805	25.83	R1	Single-Family Residential District	
110083805	25.83	R1	Single-Family Residential District	
110083805	25.83	R1	Single-Family Residential District	
110083805	25.83	R1	Single-Family Residential District	
110083805	25.83	R1	Single-Family Residential District	
110083805	25.83	R1	Single-Family Residential District	
110083805	25.83	R1	Single-Family Residential District	
110083805	25.83	R1	Single-Family Residential District	
110083805		R1	Single-Family Residential District	
110083805	25.83	R1	Single-Family Residential District	
110083805	25.83	R1	Single-Family Residential District	
110083805	25.83	R1	Single-Family Residential District	
110083805	25.83	R1	Single-Family Residential District	
110083805	25.83	R1	Single-Family Residential District	
110083805	25.83	R1	Single-Family Residential District Single-Family Residential District	
110083805 110083805	25.83 25.83	R1 R1	Single-Family Residential District Single-Family Residential District	
110083805	25.83	R1	Single-Family Residential District	
110083805	25.83	R1	Single-Family Residential District	
110083805	25.83	R1	Single-Family Residential District	
110083805	25.83	R1	Single-Family Residential District	
110083805	25.83	R1	Single-Family Residential District	
110083003	0.50	R1	Single-Family Residential District	
110084002	0.54	R1	Single-Family Residential District	
110084029	0.45	R1	Single-Family Residential District	
110084038	0.43	R1	Single-Family Residential District	
110084056	0.51	R1	Single-Family Residential District	

Table 3: Vacant Parcels with Residential and Non-Residential Zoning

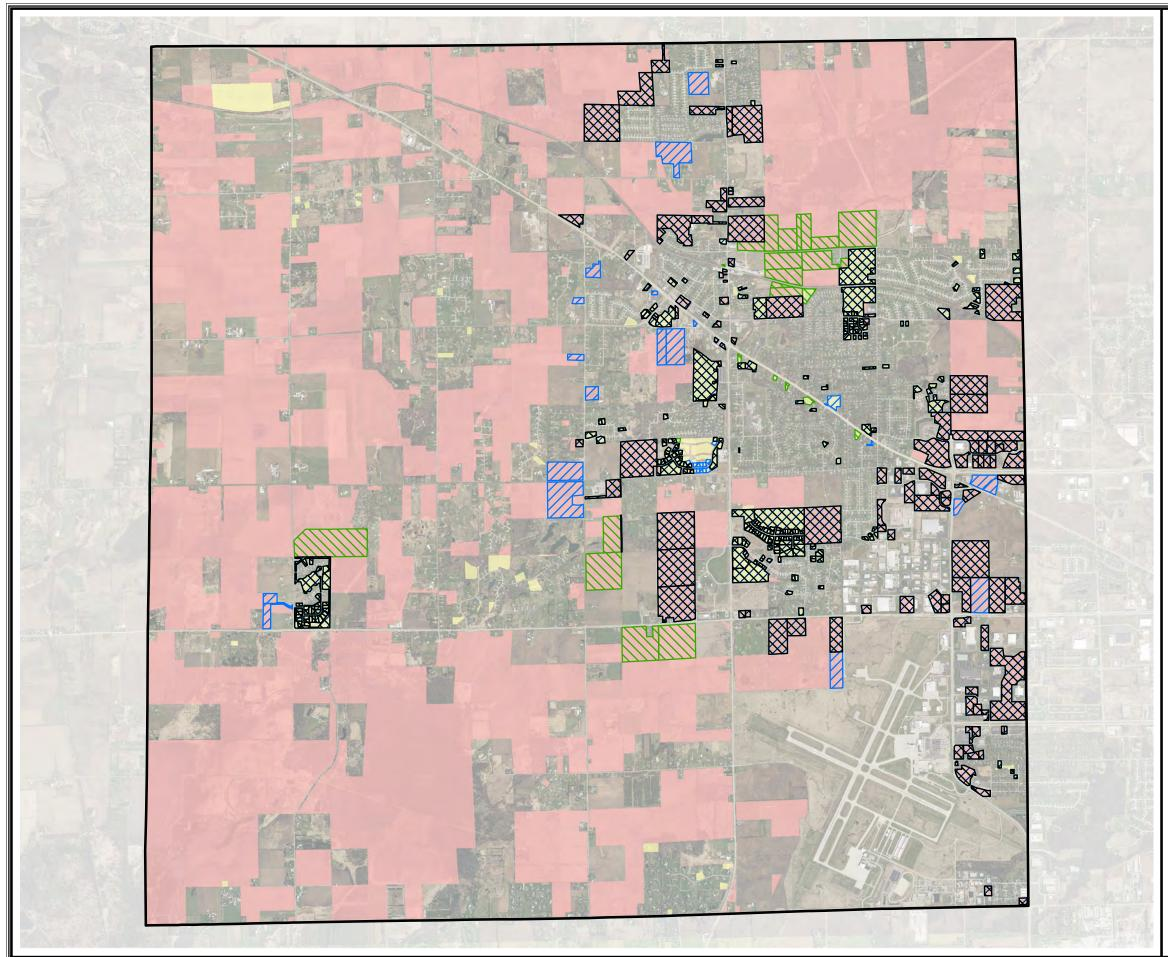
		Tuount i urooro	with Residential and Non-Residential Zoning	aontia Lonnig
Parcel ID	Acreage	Zoning Code	Residential	Non-Residential
110084057	0.56	R1	Single-Family Residential District	Non-Residential
110084057	9.21	R1	Single-Family Residential District	
110084058	9.21	R1	Single-Family Residential District	
110084058	9.21	R1	Single-Family Residential District	
110084058	9.21	R1	Single-Family Residential District	
110084058	9.21	R1	Single-Family Residential District	
110084059	0.49	R1	Single-Family Residential District	
110084060	0.10	R1	Single-Family Residential District	
110084112	1.20	R1	Single-Family Residential District	
110084113	0.99	R1	Single-Family Residential District	
110084114	0.87	R1	Single-Family Residential District	
110084115	0.60	R1	Single-Family Residential District	
110084121	0.55	R1	Single-Family Residential District	
110084123	0.39	R1	Single-Family Residential District	
110084124	0.39	R1	Single-Family Residential District	
110084125	0.36	R1	Single-Family Residential District	
110084128	0.36	R1	Single-Family Residential District	
110084129	0.36	R1	Single-Family Residential District	
110084131	19.28	R1	Single-Family Residential District	
110084802	1.03	R1	Single-Family Residential District	
110108100	1.05	R1	Single-Family Residential District	
110116000	0.11	R1	Single-Family Residential District	
110116002	0.39	R1	Single-Family Residential District	
110116012	3.90	R1	Single-Family Residential District	
110117010	0.88	R1	Single-Family Residential District	
110117200	0.05	R1	Single-Family Residential District	
110126200	0.00	R1	Single-Family Residential District	
110128900	0.18	R1	Single-Family Residential District	
110129101	0.00	R1	Single-Family Residential District	
110129300	0.00	R1	Single-Family Residential District	
110129400	0.00	R1	Single-Family Residential District	
110129700	0.00	R1	Single-Family Residential District	
110131100	0.00	R1	Single-Family Residential District	
110144000	0.00	R1	Single-Family Residential District	
110153600	0.00	R1	Single-Family Residential District	
110153700	0.33	R1	Single-Family Residential District	
110153800	1.02	R1	Single-Family Residential District	
110153900	0.41	R1	Single-Family Residential District	
110154000	0.24	R1	Single-Family Residential District	
110154100	0.32	R1	Single-Family Residential District	
110167700	2.10	R1	Single-Family Residential District	
110168700	1.00	R1	Single-Family Residential District	
110170500	0.00	R1	Single-Family Residential District	
110181200	0.00	R1	Single-Family Residential District	
110188200	0.00	R1	Single-Family Residential District	
110192300	0.00	R1	Single-Family Residential District	
110203000	0.00	R1	Single-Family Residential District	
110210000	0.00	R1	Single-Family Residential District	
110213500	0.00	R1	Single-Family Residential District	
110215000	0.00	R1	Single-Family Residential District	
110215600	0.00	R1	Single-Family Residential District	

Table 3: Vacant Parcels with Residential and Non-Residential Zoning

			with Residential and Non-Residential and Non-R	20111111 = 0.1111g
Parcel ID	Acreage	Zoning Code	Residential	Non-Residential
110215700	0.00	R1	Single-Family Residential District	Non-Residential
110213700	0.00	R1	Single-Family Residential District	
110225300	0.00	R1	Single-Family Residential District	
110245100	1.79	R1	Single-Family Residential District	
110240400	0.00	R1	Single-Family Residential District	
110251000	0.00	R1	Single-Family Residential District	
110239900	0.61	R1	Single-Family Residential District	
110274200	0.01	R1	Single-Family Residential District	
110276600	0.92	R1	Single-Family Residential District	
110278200	0.92	R1	Single-Family Residential District	
110278400	0.83	R1	Single-Family Residential District	
110276400	0.73	R1	Single-Family Residential District	
110284900	1.05	R1	Single-Family Residential District	
110284900	1.43	R1	Single-Family Residential District	
110330900	1.43	R1	Single-Family Residential District Single-Family Residential District	
110332700	3.64	R1	Single-Family Residential District Single-Family Residential District	
110342100	0.62	R1	Single-Family Residential District Single-Family Residential District	
	0.62	R1	,	
110344300 110347900	0.76	R1	Single-Family Residential District	
		R1	Single-Family Residential District	
110365400	2.30		Single-Family Residential District	
110374500	0.38	R1	Single-Family Residential District	
110374700	0.38	R1	Single-Family Residential District	
110380000	0.47	R1	Single-Family Residential District	
110387800	0.76	R1	Single-Family Residential District	
110403700	1.00	R1	Single-Family Residential District	
110403900	1.00	R1	Single-Family Residential District	
110405900	0.33	R1	Single-Family Residential District	
110406100	0.82	R1	Single-Family Residential District	
110406200	0.56	R1	Single-Family Residential District	
110406400	0.61	R1	Single-Family Residential District	
110406500	0.78	R1	Single-Family Residential District	
110406600 110409100	0.66 1.79	R1	Single-Family Residential District	
	-	R1	Single-Family Residential District	
110409101	3.12	R1	Single-Family Residential District	
110410100	0.76	R1	Single-Family Residential District	
110411200	0.55	R1	Single-Family Residential District	
110412300	8.55	R1	Single-Family Residential District	
110416600	0.60	R1	Single-Family Residential District	
110416700	0.64	R1	Single-Family Residential District	
110420500	0.47	R1	Single-Family Residential District	
110421600	0.58	R1	Single-Family Residential District	
110421800	0.41	R1	Single-Family Residential District	
110421900	0.38	R1	Single-Family Residential District	
110422200	0.63	R1	Single-Family Residential District	
110422300	0.70	R1	Single-Family Residential District	
110422600	0.41	R1	Single-Family Residential District	
110422700	0.40	R1	Single-Family Residential District	
110423600	0.46	R1	Single-Family Residential District	
110423700	0.46	R1	Single-Family Residential District	
110426900	3.95	R1	Single-Family Residential District	
110427300	0.70	R1	Single-Family Residential District	

Table 3: Vacant Parcels with Residential and Non-Residential Zoning

Davastin	A 04000		Zoning		
Parcel ID	Acreage	Zoning Code	Residential	Non-Residential	
110427500	0.56	R1	Single-Family Residential District		
110428600	0.62	R1	Single-Family Residential District		
110429400	0.56	R1	Single-Family Residential District		
110430100	0.69	R1	Single-Family Residential District		
110430600	15.90	R1	Single-Family Residential District		
110430600	15.90	R1	Single-Family Residential District		
110430600	15.90	R1	Single-Family Residential District		
110430600	15.90	R1	Single-Family Residential District		
110430600	15.90	R1	Single-Family Residential District		
	2326.72	R1 Total			
110057402	2.39	R2	Two-Family Residential District		
110057403	0.57	R2	Two-Family Residential District		
110289600	0.54	R2	Two-Family Residential District		
110290200	0.38	R2	Two-Family Residential District		
110290400	0.41	R2	Two-Family Residential District		
110290600	0.37	R2	Two-Family Residential District		
110290700	0.41	R2	Two-Family Residential District		
110357100	0.90	R2	Two-Family Residential District		
110357300	0.88	R2	Two-Family Residential District		
110357500	1.04	R2	Two-Family Residential District		
110363500	1.35	R2	Two-Family Residential District		
110363700	0.46	R2	Two-Family Residential District		
110363800	0.40	R2	Two-Family Residential District		
110364300	9.78	R2	Two-Family Residential District		
110364300	9.78	R2	Two-Family Residential District		
	29.66	R2 Total			
110084130	8.60	R3	Multifamily Residential District		
110246800	1.33	R3	Multifamily Residential District		
	9.93	R3 Total			
	13172.73	Grand Total			



Map 2 Vacant Residential/Non-**Residential Parcels with Services**

Access to Services

Both Water and Sewer Access (351)

1,089



Water Access (385)




Sewer Access (376)

Vacant Parcels

Zoned Residential (343)



Zoned Non-Residential (746)



Base data regional counties 2019 Parcel data - Wisconsin Land Information Program (WLIP). Version 5 Statewide Parcel Database (2019). Madison, WI: Wisconsin Department of Administration (DOA); Wisconsin State Cartographer's Office (SCO).
Available via web download site:
http://www.sco.wisc.edu/parcels/data. [June 30, 2019].

This data was created for use by the East Central Wisconsin Regional Planning Commission Geographic Information System. Any other use/application of this information is the responsibility of the user and such use/application is at their own risk. East Central Wisconsin Regional Planning Commission disclaims all liability regarding fitness of the information for any use other than for East Central Wisconsin Regional Planning Commission business.

PREPARED NOVEMBER 2019 BY:



MZ O:\2436_StatutoryHousingReports\mxd\Report_Utilities.mxd

East Central Wisconsin Regional Planning Commission

Table 4: Vacant Residential and Non-Residential Parcels with Services

			Zoning			
Parcel ID	Acreage	Zoning Code	Residential	Non-Residential	Water	Sewer
110007600	3.80	AGD	Residential	General Agricultural District	Yes	Yes
110007601	32.41	AGD		General Agricultural District	Yes	Yes
110007001	0.60	AGD		General Agricultural District	Yes	Yes
110008404	0.52	AGD		General Agricultural District	Yes	Yes
110008909	5.62	AGD		General Agricultural District	Yes	Yes
110009400	13.27	AGD		General Agricultural District	Yes	No
110010100	19.45	AGD		General Agricultural District	Yes	Yes
110010100	40.00	AGD		General Agricultural District	Yes	Yes
110010600	2.71	AGD		General Agricultural District	Yes	Yes
110010601	0.40	AGD		General Agricultural District	Yes	Yes
110010001	23.40	AGD		General Agricultural District	Yes	No
110010304	5.41	AGD		General Agricultural District	Yes	Yes
110027303	2.13	AGD		General Agricultural District	Yes	No
110029113	6.35	AGD		General Agricultural District	Yes	Yes
110029202	2.11	AGD		General Agricultural District	Yes	Yes
110029204	24.33	AGD		General Agricultural District	Yes	Yes
110029300	4.94	AGD		General Agricultural District	Yes	Yes
110029703	5.50	AGD		General Agricultural District	Yes	No
110031310	1.04	AGD		General Agricultural District	Yes	Yes
110033001	10.00	AGD		General Agricultural District	No	Yes
110037100	10.00	AGD		General Agricultural District	No	Yes
110037300	40.00	AGD		General Agricultural District	No	Yes
110037400	0.57	AGD		General Agricultural District	Yes	Yes
110037602	0.57	AGD		General Agricultural District	Yes	Yes
110037002	10.00	AGD		General Agricultural District	Yes	Yes
110037700	29.12	AGD		General Agricultural District	Yes	Yes
110037900	7.16	AGD		General Agricultural District	No	Yes
110037903	5.00	AGD		General Agricultural District	No	Yes
110038000	15.00	AGD		General Agricultural District	No	Yes
110038300	12.00	AGD		General Agricultural District	No	Yes
110038300	20.00	AGD		General Agricultural District	No	Yes
110030400	8.73	AGD		General Agricultural District	No	Yes
110040400	22.82	AGD		General Agricultural District	Yes	Yes
110040307	2.22	AGD		General Agricultural District	No	Yes
110040704	17.28	AGD		General Agricultural District	No	Yes
110040703	35.55	AGD		General Agricultural District	Yes	Yes
110043000	0.41	AGD		General Agricultural District	Yes	Yes
110060300	20.00	AGD		General Agricultural District	Yes	No
110061700	10.00	AGD		General Agricultural District	Yes	No
110061800	5.40	AGD		General Agricultural District	Yes	No
110063600	39.00	AGD		General Agricultural District	Yes	Yes
110063600	1.00	AGD		General Agricultural District	Yes	Yes
110064200	3.00	AGD		General Agricultural District	Yes	No
110064404	1.77	AGD		General Agricultural District	Yes	Yes
110066700	20.00	AGD		General Agricultural District	Yes	No
110074501	4.57	AGD		General Agricultural District	Yes	No
110074504	6.46	AGD		General Agricultural District	Yes	No
110074304	59.04	AGD		General Agricultural District	No	Yes
110076201	36.63	AGD		General Agricultural District	Yes	No
110077400	40.00	AGD		General Agricultural District	Yes	Yes
110080800	0.75	AGD		General Agricultural District	Yes	Yes
110000001	0.75	AGD		General Agricultural District	162	162

Table 4: Vacant Residential and Non-Residential Parcels with Services

Non-Residential Non-Residential Water	Yes
110080900	Yes
110081400	Yes
110081800	Yes Yes Yes Yes Yes Yes No Yes
110082200 40.00 AGD General Agricultural District Yes 110082300 36.57 AGD General Agricultural District Yes 110083300 40.00 AGD General Agricultural District Yes 110086702 8.92 AGD General Agricultural District Yes 110091800 14.79 AGD General Agricultural District Yes 110092000 15.00 AGD General Agricultural District Yes 110092400 9.83 AGD General Agricultural District Yes 110094200 38.18 AGD General Agricultural District No 110094801 35.95 AGD General Agricultural District No 110121600 0.33 AGD General Agricultural District Yes 110044200 20.00 BP Business Park District Yes 110045400 11.34 BP Business Park District Yes 110048100 9.25 BP Business Park District Yes <td< td=""><td>Yes Yes Yes Yes No Yes Yes Yes Yes Yes Yes Yes Yes Yes Yes</td></td<>	Yes Yes Yes Yes No Yes
110082300 36.57 AGD General Agricultural District Yes	Yes Yes Yes Yes No Yes
110083300 40.00 AGD General Agricultural District Yes 110086702 8.92 AGD General Agricultural District Yes 110091800 14.79 AGD General Agricultural District Yes 110092000 15.00 AGD General Agricultural District Yes 110092400 9.83 AGD General Agricultural District Yes 110094200 38.18 AGD General Agricultural District No 110094801 35.95 AGD General Agricultural District No 110121600 0.33 AGD General Agricultural District No 110044200 0.33 AGD General Agricultural District Yes 110044200 20.00 BP Business Park District Yes 110045400 11.34 BP Business Park District Yes 110048100 9.25 BP Business Park District Yes 110048202 4.84 BP Business Park District Yes 110352200<	Yes Yes Yes No Yes
110086702 8.92 AGD General Agricultural District Yes 110091800 14.79 AGD General Agricultural District Yes 110092000 15.00 AGD General Agricultural District Yes 110092400 9.83 AGD General Agricultural District Yes 110094200 38.18 AGD General Agricultural District No 110094801 35.95 AGD General Agricultural District No 110121600 0.33 AGD General Agricultural District Yes 997.16 AGD Total AGD Total Business Park District Yes 110044200 20.00 BP Business Park District Yes 110047900 20.00 BP Business Park District Yes 110048100 9.25 BP Business Park District Yes 110048202 4.84 BP Business Park District Yes 110352200 8.04 BP Business Park District Yes 110352200	Yes Yes No Yes
110091800 14.79 AGD General Agricultural District Yes 110092000 15.00 AGD General Agricultural District Yes 110092400 9.83 AGD General Agricultural District Yes 110094200 38.18 AGD General Agricultural District No 110094801 35.95 AGD General Agricultural District No 110121600 0.33 AGD General Agricultural District Yes 997.16 AGD Total AGD Total Business Park District Yes 110044200 20.00 BP Business Park District Yes 110047900 20.00 BP Business Park District Yes 110048100 9.25 BP Business Park District Yes 110048202 4.84 BP Business Park District Yes 110352200 8.04 BP Business Park District Yes 110352400 2.50 BP Business Park District Yes 110352401 <t< td=""><td>Yes No Yes Yes Yes Yes Yes Yes Yes Yes Yes Yes</td></t<>	Yes No Yes
110092000 15.00 AGD General Agricultural District Yes 110092400 9.83 AGD General Agricultural District Yes 110094200 38.18 AGD General Agricultural District No 110094801 35.95 AGD General Agricultural District No 110121600 0.33 AGD General Agricultural District Yes 997.16 AGD Total Business Park District Yes 11004200 20.00 BP Business Park District Yes 110045400 11.34 BP Business Park District Yes 110047900 20.00 BP Business Park District Yes 110048100 9.25 BP Business Park District Yes 110048202 4.84 BP Business Park District Yes 110352200 8.04 BP Business Park District Yes 110352301 0.92 BP Business Park District Yes 110352400 2.50 BP	No Yes
110092400 9.83 AGD General Agricultural District Yes 110094200 38.18 AGD General Agricultural District No 110094801 35.95 AGD General Agricultural District No 110121600 0.33 AGD General Agricultural District Yes 997.16 AGD Total	Yes
110094200 38.18 AGD General Agricultural District No 110094801 35.95 AGD General Agricultural District No 110121600 0.33 AGD General Agricultural District Yes 997.16 AGD Total Susiness Park District Yes 110044200 20.00 BP Business Park District Yes 110047900 20.00 BP Business Park District Yes 110048100 9.25 BP Business Park District Yes 110048202 4.84 BP Business Park District Yes 110352200 8.04 BP Business Park District Yes 110352301 0.92 BP Business Park District Yes 110352400 2.50 BP Business Park District Yes 110352401 2.04 BP Business Park District Yes	Yes
110094801 35.95 AGD General Agricultural District No 110121600 0.33 AGD General Agricultural District Yes 997.16 AGD Total Business Park District Yes 110044200 20.00 BP Business Park District Yes 110047900 20.00 BP Business Park District Yes 110048100 9.25 BP Business Park District Yes 110048202 4.84 BP Business Park District Yes 110352200 8.04 BP Business Park District Yes 110352301 0.92 BP Business Park District Yes 110352400 2.50 BP Business Park District Yes 110352401 2.04 BP Business Park District Yes	Yes
110121600 0.33 AGD General Agricultural District Yes 997.16 AGD Total Susiness Park District Yes 110044200 20.00 BP Business Park District Yes 110045400 11.34 BP Business Park District Yes 110047900 20.00 BP Business Park District Yes 110048100 9.25 BP Business Park District Yes 110048202 4.84 BP Business Park District Yes 110048300 10.00 BP Business Park District Yes 110352200 8.04 BP Business Park District Yes 110352400 2.50 BP Business Park District Yes 110352401 2.04 BP Business Park District Yes	Yes Yes Yes Yes Yes Yes Yes Yes Yes
997.16 AGD Total 110044200 20.00 BP Business Park District Yes 110045400 11.34 BP Business Park District Yes 110047900 20.00 BP Business Park District Yes 110048100 9.25 BP Business Park District Yes 110048202 4.84 BP Business Park District Yes 110048300 10.00 BP Business Park District Yes 110352200 8.04 BP Business Park District Yes 110352301 0.92 BP Business Park District Yes 110352400 2.50 BP Business Park District Yes 110352401 2.04 BP Business Park District Yes	Yes Yes Yes Yes Yes Yes Yes Yes
110044200 20.00 BP Business Park District Yes 110045400 11.34 BP Business Park District Yes 110047900 20.00 BP Business Park District Yes 110048100 9.25 BP Business Park District Yes 110048202 4.84 BP Business Park District Yes 110048300 10.00 BP Business Park District Yes 110352200 8.04 BP Business Park District Yes 110352301 0.92 BP Business Park District Yes 110352400 2.50 BP Business Park District Yes 110352401 2.04 BP Business Park District Yes	Yes Yes Yes Yes Yes Yes
110044200 20.00 BP Business Park District Yes 110045400 11.34 BP Business Park District Yes 110047900 20.00 BP Business Park District Yes 110048100 9.25 BP Business Park District Yes 110048202 4.84 BP Business Park District Yes 110048300 10.00 BP Business Park District Yes 110352200 8.04 BP Business Park District Yes 110352301 0.92 BP Business Park District Yes 110352400 2.50 BP Business Park District Yes 110352401 2.04 BP Business Park District Yes	Yes Yes Yes Yes Yes Yes
110045400 11.34 BP Business Park District Yes 110047900 20.00 BP Business Park District Yes 110048100 9.25 BP Business Park District Yes 110048202 4.84 BP Business Park District Yes 110048300 10.00 BP Business Park District Yes 110352200 8.04 BP Business Park District Yes 110352301 0.92 BP Business Park District Yes 110352400 2.50 BP Business Park District Yes 110352401 2.04 BP Business Park District Yes	Yes Yes Yes Yes Yes Yes
110047900 20.00 BP Business Park District Yes 110048100 9.25 BP Business Park District Yes 110048202 4.84 BP Business Park District Yes 110048300 10.00 BP Business Park District Yes 110352200 8.04 BP Business Park District Yes 110352301 0.92 BP Business Park District Yes 110352400 2.50 BP Business Park District Yes 110352401 2.04 BP Business Park District Yes	Yes Yes Yes Yes
110048100 9.25 BP Business Park District Yes 110048202 4.84 BP Business Park District Yes 110048300 10.00 BP Business Park District Yes 110352200 8.04 BP Business Park District Yes 110352301 0.92 BP Business Park District Yes 110352400 2.50 BP Business Park District Yes 110352401 2.04 BP Business Park District Yes	Yes Yes Yes
110048202 4.84 BP Business Park District Yes 110048300 10.00 BP Business Park District Yes 110352200 8.04 BP Business Park District Yes 110352301 0.92 BP Business Park District Yes 110352400 2.50 BP Business Park District Yes 110352401 2.04 BP Business Park District Yes	Yes Yes
110048300 10.00 BP Business Park District Yes 110352200 8.04 BP Business Park District Yes 110352301 0.92 BP Business Park District Yes 110352400 2.50 BP Business Park District Yes 110352401 2.04 BP Business Park District Yes	Yes
110352200 8.04 BP Business Park District Yes 110352301 0.92 BP Business Park District Yes 110352400 2.50 BP Business Park District Yes 110352401 2.04 BP Business Park District Yes	
110352301 0.92 BP Business Park District Yes 110352400 2.50 BP Business Park District Yes 110352401 2.04 BP Business Park District Yes Business Park District Yes	
110352400 2.50 BP Business Park District Yes 110352401 2.04 BP Business Park District Yes	Yes
110352401 2.04 BP Business Park District Yes	Yes
	Yes
	Yes
110352501 2.04 BF Business Park District Yes	Yes
110352700 3.23 BP Business Park District Yes	Yes
110352700 3.13 BP Business Park District Yes	Yes
110352900 3.13 BP Business Park District Yes	Yes
	Yes
	res
107.34 BP Total	
110030801 1.19 GC General Commercial District Yes	Yes
110032400 0.68 GC General Commercial District Yes	Yes
110033200 0.14 GC General Commercial District No	Yes
110033300 0.29 GC General Commercial District Yes	Yes
110033900 0.19 GC General Commercial District Yes	Yes
110035300 1.73 GC General Commercial District Yes	Yes
110035500 2.00 GC General Commercial District Yes	No
110047600 23.21 GC General Commercial District Yes	Yes
110050500 0.84 GC General Commercial District Yes	Yes
110060700 0.81 GC General Commercial District Yes	Yes
110061200 0.42 GC General Commercial District Yes	Yes
110084300 1.58 GC General Commercial District Yes	Yes
110084301 1.10 GC General Commercial District Yes	Yes
110085604 6.14 GC General Commercial District Yes	Yes
110085900 0.98 GC General Commercial District Yes	Yes
110085905 7.22 GC General Commercial District Yes	No
110085906 4.28 GC General Commercial District Yes	No
110086201 4.00 GC General Commercial District Yes	Yes
110086202 3.60 GC General Commercial District Yes	No
	Yes

Table 4: Vacant Residential and Non-Residential Parcels with Services

110088000 2.15 GC General Commercial District Yes 110091111 0.26 GC General Commercial District Yes 110091111 0.26 GC General Commercial District Yes 110092600 18.19 GC General Commercial District Yes 110092600 18.19 GC General Commercial District Yes 110176200 1.14 GC General Commercial District Yes 110176200 1.14 GC General Commercial District Yes 110176300 2.13 GC General Commercial District Yes 110176300 2.13 GC General Commercial District Yes 110176300 3.85 GC General Commercial District Yes 110179803 0.61 GC General Commercial District Yes 110179804 0.61 GC General Commercial District Yes 110179804 0.61 GC General Commercial District Yes 110239002 1.15 GC General Commercial District Yes 110239002 1.15 GC General Commercial District Yes 110239102 0.63 GC General Commercial District Yes 110278900 3.10 GC General Commercial District Yes 110278900 2.74 GC General Commercial District Yes 110278900 1.99 GC General Commercial District Yes 110278900 1.99 GC General Commercial District Yes 11038500 1.54 GC General Commercial District Yes 11038500 15.40 IND Industrial District Yes 110038601 1.37 IND Industrial District Yes 110049002 2.21 IND Industrial District Yes 110088500 19.63 IND Industrial District Yes 110088500 19.63 IND Industrial District Yes 11008800 19.63 IND Industrial District Yes 11008800 19.63 IND Industrial District Yes 110089006 13.31 IND Indust			Table 4. Vacai	nt Residential and Non-Residential Parcels with Services Zoning		
110088000 2.15 GC General Commercial District Yes 110091111 0.26 GC General Commercial District Yes 110091112 0.87 GC General Commercial District Yes 110092800 18.19 GC General Commercial District Yes 110124401 1.54 GC General Commercial District Yes 110176200 1.14 GC General Commercial District Yes 110176200 1.14 GC General Commercial District Yes 110176300 2.13 GC General Commercial District Yes 110176500 3.85 GC General Commercial District Yes 110179803 0.61 GC General Commercial District Yes 110179803 0.61 GC General Commercial District Yes 110179804 0.61 GC General Commercial District Yes 110239002 1.15 GC General Commercial District Yes 110239002 0.63 GC General Commercial District Yes 110239500 3.10 GC General Commercial District Yes 110239500 3.10 GC General Commercial District Yes 110278900 2.74 GC General Commercial District Yes 110278900 2.99 GC General Commercial District Yes 110376002 0.69 GC General Commercial District Yes 110376000 3.40 IND Industrial District Yes 110038500 15.40 IND Industrial District Yes 110038500 15.40 IND Industrial District Yes 110038500 19.63 IND Industrial District Yes 11008800 19.63 IND Industrial District Yes 11008800 19.63 IND Industrial District Yes 11008800 19.63 IND Industrial District Yes 110089006 13.31 IND Industrial Distri	Parcel ID	Acreage	Zoning Code		Water	Sewer
110091111	440000000	0.45				V
110091112					_	Yes Yes
110092600						Yes
10124401						Yes
10176200						Yes
10176300 2.13 GC General Commercial District Yes 10176500 3.85 GC General Commercial District Yes 10179803 0.61 GC General Commercial District Yes 110179804 0.61 GC General Commercial District Yes 110239002 1.15 GC General Commercial District Yes 110239002 1.15 GC General Commercial District Yes 110239102 0.63 GC General Commercial District Yes 110239500 3.10 GC General Commercial District Yes 110278800 2.74 GC General Commercial District Yes 110278900 1.99 GC General Commercial District Yes 11037600 0.69 GC General Commercial District Yes 110377002 0.69 GC General Commercial District Yes 11037002 0.69 GC General Commercial District Yes 110317002 0.84 IND Industrial District Yes 110034200 0.84 IND Industrial District Yes 110034601 1.37 IND Industrial District Yes 110040902 2.21 IND Industrial District Yes 110040902 2.21 IND Industrial District Yes 11008800 19.63 IND Industrial District Yes 110088600 12.86 IND Industrial District Yes 110088600 12.86 IND Industrial District Yes 11008800 13.31 IND Industrial District Yes 110089006 13.31 IND Industrial District Yes 110089006 13.31 IND Industrial District Yes 110089006 4.39 IND Industrial District Yes 110089006 4.39 IND Industrial District Yes 110089006 4.39 IND Industrial District Yes 110089101 49.30 IND Industrial District Yes 110089103 4.39 IND Industrial District Yes 110089104 49.30 IND Industrial District Yes 110089106 4.39 IND Industrial District Yes 110089106 4.39 IND Industrial District Yes 110089106 4.39 IND Industrial District Yes 110089106 4.30 IND Industrial District					_	Yes
10176500 3.85 GC General Commercial District Yes 110179803 0.61 GC General Commercial District Yes 110179804 0.61 GC General Commercial District Yes 110239002 1.15 GC General Commercial District Yes 110239102 0.63 GC General Commercial District Yes 110239500 3.10 GC General Commercial District Yes 110239500 3.10 GC General Commercial District Yes 110278900 1.99 GC General Commercial District Yes 110278900 1.99 GC General Commercial District Yes 110357002 0.69 GC General Commercial District Yes 110357002 0.69 GC General Commercial District Yes 110031200 0.84 IND Industrial District Yes 110031200 0.84 IND Industrial District Yes 110038600 15.40 IND Industrial District Yes 110038601 1.37 IND Industrial District Yes 110049002 2.21 IND Industrial District Yes 110049002 2.21 IND Industrial District Yes 110088400 39.66 IND Industrial District Yes 110088600 19.63 IND Industrial District Yes 110088600 19.63 IND Industrial District Yes 110088600 15.86 IND Industrial District Yes 11008800 16.64 IND Industrial District Yes 110089006 13.31 IND Industrial District Yes 110089006 13.31 IND Industrial District Yes 110089006 3.31 IND Industrial District Yes 110089005 4.39 IND Industrial District Yes 110089006 3.31 IND Industrial District Yes 110089005 4.39 IND Industrial District Yes 110089006 3.31 IND Industrial District Yes 110089006 3.31 IND Industrial District Yes 110089006 4.39 IND Industrial District Yes 110089006 4.30 IND Industrial District Yes 110089006 4.30 IND Industrial District Yes						Yes
10179803 0.61 GC General Commercial District Yes 110179804 0.61 GC General Commercial District Yes 110239002 1.15 GC General Commercial District Yes 110239102 0.63 GC General Commercial District Yes 110239500 3.10 GC General Commercial District Yes 110279800 2.74 GC General Commercial District Yes 110279800 1.99 GC General Commercial District Yes 110279800 1.99 GC General Commercial District Yes 110357002 0.69 GC General Commercial District Yes 110357002 0.69 GC General Commercial District Yes 110031200 0.84 IND Industrial District Yes 110033800 15.40 IND Industrial District Yes 110038601 1.37 IND Industrial District Yes 110040902 2.21 IND Industrial District Yes 110040902 2.21 IND Industrial District Yes 11008800 19.63 IND Industrial District Yes 11008900 13.31 IND Industrial District Yes 11008900 13				<u> </u>		Yes
110179804 0.61 GC General Commercial District Yes 110239002 1.15 GC General Commercial District Yes 110239102 0.63 GC General Commercial District Yes 110239500 3.10 GC General Commercial District Yes 110278800 2.74 GC General Commercial District Yes 110278900 1.99 GC General Commercial District Yes 110377002 0.69 GC General Commercial District Yes 110377002 0.69 GC General Commercial District Yes 110031200 0.84 IND Industrial District Yes 110031200 0.84 IND Industrial District Yes 110038500 15.40 IND Industrial District Yes 110049002 2.21 IND Industrial District Yes 110040902 2.21 IND Industrial District Yes 110040902 2.21 IND Industrial District Yes 110048800 39.66 IND Industrial District Yes 110088400 39.68 IND Industrial District Yes 110088500 12.86 IND Industrial District Yes 110088500 12.86 IND Industrial District Yes 11008800 12.86 IND Industrial District Yes 110089006 13.31 IND Industrial District Yes 110089006 13.31 IND Industrial District Yes 110089006 4.39 IND Industrial District Yes 110089004 5.52 IND Industrial District Yes 110089005 4.39 IND Industrial District Yes 110089006 4.39 IND Industrial District Yes 110091103 7.73 IND Industrial District Yes 110091103 7.73 IND Industrial District Yes 110091103 7.73 IND Industrial District Yes 110091103 7.65 IND Industrial District Yes 1100234000 0.00 IND Industrial District Yes 110234000 0.00 IND Industrial District Yes 110234000 0.01 IND Industrial District Yes 110234000 0.01 IND Industrial District Yes 110278600 4.16						Yes
110239002				<u> </u>		Yes
110239102						Yes
110239500 3.10 GC General Commercial District Yes 110278800 2.74 GC General Commercial District Yes 110278800 1.99 GC General Commercial District Yes 110357002 0.69 GC General Commercial District Yes 1104.29 GC General Commercial District Yes 1104.29 GC General Commercial District Yes 110031200 0.84 IND Industrial District Yes 110038500 15.40 IND Industrial District Yes 110038601 1.37 IND Industrial District Yes 110040902 2.21 IND Industrial District Yes 110040902 2.21 IND Industrial District Yes 110088400 39.66 IND Industrial District Yes 110088500 19.63 IND Industrial District Yes 110088600 12.86 IND Industrial District Yes 110088600 12.86 IND Industrial District Yes 11008800 16.64 IND Industrial District Yes 11008906 13.31 IND Industrial District Yes 11008906 13.31 IND Industrial District Yes 110089204 5.52 IND Industrial District Yes 110089205 4.39 IND Industrial District Yes 110091103 7.73 IND Industrial District Yes 110091106 2.62 IND Industrial District Yes 110091106 2.62 IND Industrial District Yes 110240200 6.71 IND Industrial District Yes 110240200 1.81 IND Industrial District Yes 110240200 1.81 IND Industrial District Yes 110247600 4.16 IND Industrial District Yes 110278600 4.16 IND Industrial District Yes 1						Yes
110278800 2.74 GC General Commercial District Yes 110278900 1.99 GC General Commercial District Yes 110357002 0.69 GC General Commercial District Yes 1104.29 GC Total						Yes
110278900 1.99 GC General Commercial District Yes 110357002 0.69 GC General Commercial District Yes 1104.29 GC Total						Yes
10357002						Yes
104.29 GC Total						No
110031200 0.84 IND	110337002			General Commercial District	163	INO
110038500 15.40 IND Industrial District No	110031200			Industrial District	Ves	Yes
110038601 1.37						Yes
110040902 2.21 IND Industrial District Yes 110040902 2.21 IND Industrial District Yes 110088400 39.66 IND Industrial District Yes 110088500 19.63 IND Industrial District Yes 110088600 12.86 IND Industrial District Yes 110089006 13.31 IND Industrial District Yes 110089101 49.30 IND Industrial District Yes 110089204 5.52 IND Industrial District Yes 110091103 7.73 IND Industrial District Yes 110091106 2.62 IND Industrial District Yes 110203800 0.00 IND Industrial District Yes 110234000 2.01 IND Industrial District Yes 110240200 1.81 IND Industrial District Yes 110278600 4.16 IND Industrial District						Yes
110040902 2.21 IND Industrial District Yes 110088400 39.66 IND Industrial District Yes 110088500 19.63 IND Industrial District Yes 110088600 12.86 IND Industrial District Yes 110088800 16.64 IND Industrial District Yes 110089006 13.31 IND Industrial District Yes 110089101 49.30 IND Industrial District Yes 110089204 5.52 IND Industrial District Yes 110091103 7.73 IND Industrial District Yes 110091106 2.62 IND Industrial District Yes 110203800 0.00 IND Industrial District Yes 110234000 2.01 IND Industrial District Yes 110240200 1.81 IND Industrial District Yes 110278600 4.16 IND Industrial District <td< td=""><td></td><td></td><td></td><td></td><td></td><td>Yes</td></td<>						Yes
110088400 39.66 IND Industrial District Yes 110088500 19.63 IND Industrial District Yes 110088600 12.86 IND Industrial District Yes 110088800 16.64 IND Industrial District Yes 110089006 13.31 IND Industrial District Yes 110089101 49.30 IND Industrial District Yes 110089204 5.52 IND Industrial District Yes 110089205 4.39 IND Industrial District Yes 110091103 7.73 IND Industrial District Yes 110091106 2.62 IND Industrial District Yes 110203800 0.00 IND Industrial District Yes 110232700 6.71 IND Industrial District Yes 110234000 2.01 IND Industrial District Yes 110278600 4.16 IND Industrial District <td< td=""><td></td><td></td><td></td><td></td><td>_</td><td>Yes</td></td<>					_	Yes
110088500 19.63 IND Industrial District Yes 110088600 12.86 IND Industrial District Yes 110088800 16.64 IND Industrial District Yes 110089006 13.31 IND Industrial District Yes 110089101 49.30 IND Industrial District Yes 110089204 5.52 IND Industrial District Yes 110089205 4.39 IND Industrial District Yes 110091103 7.73 IND Industrial District Yes 110091106 2.62 IND Industrial District Yes 110203800 0.00 IND Industrial District Yes 110232700 6.71 IND Industrial District Yes 110240200 1.81 IND Industrial District Yes 110278600 4.16 IND Industrial District Yes						Yes
110088600 12.86 IND Industrial District Yes 110088800 16.64 IND Industrial District Yes 110089006 13.31 IND Industrial District Yes 110089101 49.30 IND Industrial District Yes 110089204 5.52 IND Industrial District Yes 110089205 4.39 IND Industrial District Yes 110091103 7.73 IND Industrial District Yes 110091106 2.62 IND Industrial District Yes 110203800 0.00 IND Industrial District Yes 110232700 6.71 IND Industrial District Yes 110234000 2.01 IND Industrial District Yes 110278600 4.16 IND Industrial District Yes						No
110088800 16.64 IND Industrial District Yes 110089006 13.31 IND Industrial District Yes 110089101 49.30 IND Industrial District Yes 110089204 5.52 IND Industrial District Yes 110089205 4.39 IND Industrial District Yes 110091103 7.73 IND Industrial District Yes 110091106 2.62 IND Industrial District Yes 110203800 0.00 IND Industrial District Yes 110232700 6.71 IND Industrial District Yes 110240200 1.81 IND Industrial District Yes 110278600 4.16 IND Industrial District Yes						Yes
110089006 13.31 IND Industrial District Yes 110089101 49.30 IND Industrial District Yes 110089204 5.52 IND Industrial District Yes 110089205 4.39 IND Industrial District Yes 110091103 7.73 IND Industrial District Yes 110091106 2.62 IND Industrial District Yes 110203800 0.00 IND Industrial District Yes 110232700 6.71 IND Industrial District Yes 110234000 2.01 IND Industrial District Yes 110278600 4.16 IND Industrial District Yes						Yes
110089101 49.30 IND Industrial District Yes 110089204 5.52 IND Industrial District Yes 110089205 4.39 IND Industrial District Yes 110091103 7.73 IND Industrial District Yes 110091106 2.62 IND Industrial District Yes 110203800 0.00 IND Industrial District Yes 110232700 6.71 IND Industrial District Yes 110234000 2.01 IND Industrial District Yes 110278600 4.16 IND Industrial District Yes						Yes
110089204 5.52 IND Industrial District Yes 110089205 4.39 IND Industrial District Yes 110091103 7.73 IND Industrial District Yes 110091106 2.62 IND Industrial District Yes 110203800 0.00 IND Industrial District Yes 110232700 6.71 IND Industrial District Yes 110234000 2.01 IND Industrial District Yes 110278600 4.16 IND Industrial District Yes						Yes
110089205 4.39 IND Industrial District Yes 110091103 7.73 IND Industrial District Yes 110091106 2.62 IND Industrial District Yes 110091108 2.65 IND Industrial District Yes 110203800 0.00 IND Industrial District Yes 110232700 6.71 IND Industrial District Yes 110234000 2.01 IND Industrial District Yes 110240200 1.81 IND Industrial District Yes 110278600 4.16 IND Industrial District Yes						Yes
110091103 7.73 IND Industrial District Yes 110091106 2.62 IND Industrial District Yes 110091108 2.65 IND Industrial District Yes 110203800 0.00 IND Industrial District Yes 110232700 6.71 IND Industrial District Yes 110234000 2.01 IND Industrial District Yes 110240200 1.81 IND Industrial District Yes 110278600 4.16 IND Industrial District Yes						Yes
110091106 2.62 IND Industrial District Yes 110091108 2.65 IND Industrial District Yes 110203800 0.00 IND Industrial District Yes 110232700 6.71 IND Industrial District Yes 110234000 2.01 IND Industrial District Yes 110240200 1.81 IND Industrial District Yes 110278600 4.16 IND Industrial District Yes						Yes
110091108 2.65 IND Industrial District Yes 110203800 0.00 IND Industrial District Yes 110232700 6.71 IND Industrial District Yes 110234000 2.01 IND Industrial District Yes 110240200 1.81 IND Industrial District Yes 110278600 4.16 IND Industrial District Yes						Yes
110203800 0.00 IND Industrial District Yes 110232700 6.71 IND Industrial District Yes 110234000 2.01 IND Industrial District Yes 110240200 1.81 IND Industrial District Yes 110278600 4.16 IND Industrial District Yes						Yes
110232700 6.71 IND Industrial District Yes 110234000 2.01 IND Industrial District Yes 110240200 1.81 IND Industrial District Yes 110278600 4.16 IND Industrial District Yes				<u> </u>		Yes
110234000 2.01 IND Industrial District Yes 110240200 1.81 IND Industrial District Yes 110278600 4.16 IND Industrial District Yes						Yes
110240200 1.81 IND Industrial District Yes 110278600 4.16 IND Industrial District Yes						Yes
110278600 4.16 IND Industrial District Yes						Yes
						Yes
I1102792001 5.85 I IND I I Industrial District I Yes I i	110279200	5.85	IND	Industrial District	Yes	Yes
					+	Yes
						Yes
					+	Yes
						Yes
						Yes
						Yes
						Yes
243.45 IND Total						
	110120703			Planned Commercial District	Yes	Yes
						Yes
						Yes
	110175900	2.19	PC	Planned Commercial District	Yes	Yes

Table 4: Vacant Residential and Non-Residential Parcels with Services

		Tubic 4. Vucui	Residential and Non-Residentia	The discolor with Sol visco		
Parcel ID	Acreage	Zaning Code	Zoning	Non Posidential	Water	Sewer
440470400	0.00	Zoning Code	Residential	Non-Residential	\ \	\ \ \ \ \ \ \ \ \ \ \ \ \ \ \ \ \ \ \
110176400	2.38	PC PC		Planned Commercial District	Yes	Yes
110005000	17.04	PC Total	0: 1 5 3 5 31 (:15:4:4		\	\
110005906	0.41	R1	Single-Family Residential District		Yes	Yes
110040106	7.69	R1	Single-Family Residential District		Yes	Yes
110040600	0.76	R1	Single-Family Residential District		Yes	Yes
110040602	30.48	R1	Single-Family Residential District		Yes	Yes
110040910	0.41	R1	Single-Family Residential District		Yes	Yes
110040911	0.33	R1	Single-Family Residential District		Yes	Yes
110040912	0.51	R1	Single-Family Residential District		Yes	Yes
110040913	0.48	R1	Single-Family Residential District		Yes	Yes
110040915	0.37	R1	Single-Family Residential District		Yes	Yes
110040916	0.36	R1	Single-Family Residential District		Yes	Yes
110040917	0.36	R1	Single-Family Residential District		Yes	Yes
110040919	0.31	R1	Single-Family Residential District		Yes	Yes
110040921	0.61	R1	Single-Family Residential District		Yes	Yes
110040922	0.59	R1	Single-Family Residential District		Yes	Yes
110040923	0.33	R1	Single-Family Residential District		Yes	Yes
110040924	0.31	R1	Single-Family Residential District		Yes	Yes
110040925	0.31	R1	Single-Family Residential District		Yes	Yes
110040926	0.31	R1	Single-Family Residential District		Yes	Yes
110040927	0.31	R1	Single-Family Residential District		Yes	Yes
110040928	0.37	R1	Single-Family Residential District		Yes	Yes
110040929	0.79	R1	Single-Family Residential District		Yes	Yes
110040931	0.33	R1	Single-Family Residential District		Yes	Yes
110040932	0.35	R1	Single-Family Residential District		Yes	Yes
110040933	0.41	R1	Single-Family Residential District		Yes	Yes
110040934	0.31	R1	Single-Family Residential District		Yes	Yes
110040935	0.31	R1	Single-Family Residential District		Yes	Yes
110040936	0.40	R1	Single-Family Residential District		Yes	Yes
110040937	0.39	R1	Single-Family Residential District		Yes	Yes
110040938	0.36	R1	Single-Family Residential District		Yes	Yes
110040939	0.33	R1	Single-Family Residential District		Yes	Yes
110040940	0.97	R1	Single-Family Residential District		Yes	Yes
110040941	0.32	R1	Single-Family Residential District		Yes	Yes
110040942	0.40	R1	Single-Family Residential District		Yes	Yes
110040943	21.68	R1	Single-Family Residential District		Yes	Yes
110049100	0.48	R1	Single-Family Residential District		Yes	Yes
110049501	0.81	R1	Single-Family Residential District		Yes	Yes
110051500	0.90	R1	Single-Family Residential District		No	Yes
110052600	1.34	R1	Single-Family Residential District		Yes	Yes
110052902	0.46	R1	Single-Family Residential District		No	Yes
110053100	0.60	R1	Single-Family Residential District		No	Yes
110054603	0.00	R1	Single-Family Residential District		Yes	Yes
110057703	2.00	R1	Single-Family Residential District		No	Yes
110057706	0.46	R1	Single-Family Residential District		Yes	Yes
110058001	0.10	R1	Single-Family Residential District		Yes	No
110058200	4.02	R1	Single-Family Residential District		Yes	No
110058900	1.59	R1	Single-Family Residential District		No	Yes
110059403	0.46	R1	Single-Family Residential District		Yes	No
110062611	0.71	R1	Single-Family Residential District		Yes	Yes
110064101	0.43	R1	Single-Family Residential District		Yes	Yes

Table 4: Vacant Residential and Non-Residential Parcels with Services

		Tubic 4. Vucu	Toping	T aroote with corvious		
Parcel ID	Acreage	Zoning Code	Zoning	Non Booldontial	Water	Sewer
440004400	0.45	Zoning Code	Residential	Non-Residential		N.
110064102	0.45	R1	Single-Family Residential District		Yes	No
110064113	0.45	R1	Single-Family Residential District		No	Yes
110064114	0.51	R1	Single-Family Residential District		Yes	Yes
110064116	0.51	R1	Single-Family Residential District		Yes	Yes
110064117	0.43	R1	Single-Family Residential District		Yes	Yes
110064118	0.43	R1	Single-Family Residential District		Yes	Yes
110064120	0.43	R1	Single-Family Residential District		Yes	Yes
110064121	0.44	R1	Single-Family Residential District		Yes	Yes
110064122	0.44	R1	Single-Family Residential District		Yes	Yes
110064123	0.51	R1	Single-Family Residential District		Yes	Yes
110064124	0.47	R1	Single-Family Residential District		Yes	Yes
110064125	0.47	R1	Single-Family Residential District		Yes	Yes
110064126	0.47	R1	Single-Family Residential District		Yes	Yes
110064127	6.19	R1	Single-Family Residential District		Yes	Yes
110064128	0.48	R1	Single-Family Residential District		Yes	Yes
110064129	0.42	R1	Single-Family Residential District		Yes	Yes
110064130	0.44	R1	Single-Family Residential District		Yes	Yes
110064131	0.46	R1	Single-Family Residential District		Yes	Yes
110064132	0.42	R1	Single-Family Residential District		Yes	Yes
110064133	0.45	R1	Single-Family Residential District		Yes	No
110064136	0.43	R1	Single-Family Residential District		Yes	Yes
110064138	0.43	R1	Single-Family Residential District		Yes	Yes
110064139	0.42	R1	Single-Family Residential District		Yes	Yes
110064140	0.42	R1	Single-Family Residential District		Yes	Yes
110064140	0.41	R1			Yes	Yes
110064141	0.47	R1	Single-Family Residential District		Yes	Yes
			Single-Family Residential District			
110064165	0.49	R1	Single-Family Residential District		Yes	No
110064166	0.39	R1	Single-Family Residential District		Yes	No
110064167	0.38	R1	Single-Family Residential District		Yes	No
110064168	0.38	R1	Single-Family Residential District		Yes	No
110064169	0.43	R1	Single-Family Residential District		Yes	No
110064171	0.55	R1	Single-Family Residential District		Yes	Yes
110064172	0.39	R1	Single-Family Residential District		Yes	Yes
110064173	0.39	R1	Single-Family Residential District		Yes	Yes
110064174	0.39	R1	Single-Family Residential District		Yes	No
110064175	0.39	R1	Single-Family Residential District		Yes	No
110064176	0.39	R1	Single-Family Residential District		Yes	No
110064177	0.42	R1	Single-Family Residential District		Yes	No
110064178	0.51	R1	Single-Family Residential District		Yes	No
110064179	4.19	R1	Single-Family Residential District		Yes	Yes
110076600	26.41	R1	Single-Family Residential District		Yes	Yes
110076600	26.41	R1	Single-Family Residential District		Yes	Yes
110076600	26.41	R1	Single-Family Residential District		Yes	Yes
110076600	26.41	R1	Single-Family Residential District		Yes	Yes
110076600	26.41	R1	Single-Family Residential District		Yes	Yes
110076600	26.41	R1	Single-Family Residential District		Yes	Yes
110076600	26.41	R1	Single-Family Residential District		Yes	Yes
110076600	26.41	R1	Single-Family Residential District		Yes	Yes
110076600	26.41	R1	Single-Family Residential District		Yes	Yes
110076600	26.41	R1	Single-Family Residential District		Yes	Yes
110076600	26.41	R1	Single-Family Residential District		Yes	Yes
110010000	∠U. † I	111	omgio-i aniny residential District	L	169	163

Table 4: Vacant Residential and Non-Residential Parcels with Services

			Zoning			
Parcel ID	Acreage	Zoning Code	Residential	Non-Residential	Water	Sewer
110076600	26.41	R1	Single-Family Residential District	Non-Residential	Yes	Yes
110076600	26.41	R1	Single-Family Residential District		Yes	Yes
110076600	26.41	R1	Single-Family Residential District		Yes	Yes
110076600	26.41	R1	Single-Family Residential District		Yes	Yes
110076600	26.41	R1	Single-Family Residential District		Yes	Yes
110076600	26.41	R1	Single-Family Residential District		Yes	Yes
110076600	26.41	R1	Single-Family Residential District		Yes	Yes
110076600	26.41	R1	Single-Family Residential District		Yes	Yes
110076600	26.41	R1	Single-Family Residential District		Yes	Yes
110076600	26.41	R1	Single-Family Residential District		Yes	Yes
110076600	26.41	R1	Single-Family Residential District		Yes	Yes
110076600	26.41	R1	Single-Family Residential District		Yes	Yes
110076600	26.41	R1	Single-Family Residential District		Yes	Yes
110076600	26.41	R1	Single-Family Residential District		Yes	Yes
110070000	35.11	R1	Single-Family Residential District		Yes	Yes
110083804	35.11	R1	Single-Family Residential District		Yes	Yes
110083805	25.83	R1	Single-Family Residential District		Yes	Yes
110083805	25.83	R1	Single-Family Residential District		Yes	Yes
110083805	25.83	R1	Single-Family Residential District		Yes	Yes
110083805	25.83	R1	Single-Family Residential District		Yes	Yes
110083805	25.83	R1	Single-Family Residential District		Yes	Yes
110083805	25.83	R1	Single-Family Residential District		Yes	Yes
110083805	25.83	R1	Single-Family Residential District		Yes	Yes
110083805	25.83	R1	Single-Family Residential District		Yes	Yes
110083805	25.83	R1	Single-Family Residential District		Yes	Yes
110083805	25.83	R1	Single-Family Residential District		Yes	Yes
110083805	25.83	R1	Single-Family Residential District		Yes	Yes
110083805	25.83	R1	Single-Family Residential District		Yes	Yes
110083805	25.83	R1	Single-Family Residential District		Yes	Yes
110083805	25.83	R1	Single-Family Residential District		Yes	Yes
110083805	25.83	R1	Single-Family Residential District		Yes	Yes
110083805	25.83	R1	Single-Family Residential District		Yes	Yes
110083805	25.83	R1	Single-Family Residential District		Yes	Yes
110083805	25.83	R1	Single-Family Residential District		Yes	Yes
110083805	25.83	R1	Single-Family Residential District		Yes	Yes
110083805	25.83	R1	Single-Family Residential District		Yes	Yes
110083805	25.83	R1	Single-Family Residential District		Yes	Yes
110083805	25.83	R1	Single-Family Residential District		Yes	Yes
110083805	25.83	R1	Single-Family Residential District		Yes	Yes
110083805	25.83	R1	Single-Family Residential District		Yes	Yes
110083805	25.83	R1	Single-Family Residential District		Yes	Yes
110083805	25.83	R1	Single-Family Residential District		Yes	Yes
110083805	25.83	R1	Single-Family Residential District		Yes	Yes
110083805	25.83	R1	Single-Family Residential District		Yes	Yes
110083805	25.83	R1	Single-Family Residential District		Yes	Yes
110083805	25.83	R1	Single-Family Residential District		Yes	Yes
110083805	25.83	R1	Single-Family Residential District		Yes	Yes
110083805	25.83	R1	Single-Family Residential District		Yes	Yes
110083805	25.83	R1	Single-Family Residential District		Yes	Yes
110083805	25.83	R1	Single-Family Residential District		Yes	Yes
110083805	25.83	R1	Single-Family Residential District		Yes	Yes

Table 4: Vacant Residential and Non-Residential Parcels with Services

		Tubic 4. Vuodi	Toping	T aroote with corridor		
Parcel ID	Acreage	Zoning Code	Zoning Residential	Non-Residential	Water	Sewer
110002005	25.02			Non-Residential	Vac	Vaa
110083805	25.83	R1 R1	Single-Family Residential District		Yes Yes	Yes Yes
110083805	25.83 25.83	R1	Single-Family Residential District			
110083805			Single-Family Residential District		Yes	Yes
110083805	25.83	R1	Single-Family Residential District		Yes	Yes
110083805	25.83	R1	Single-Family Residential District		Yes	Yes
110083805	25.83	R1	Single-Family Residential District		Yes	Yes
110083805	25.83	R1	Single-Family Residential District		Yes	Yes
110083805	25.83	R1	Single-Family Residential District		Yes	Yes
110083805	25.83	R1	Single-Family Residential District		Yes	Yes
110083805	25.83	R1	Single-Family Residential District		Yes	Yes
110084002	0.50	R1	Single-Family Residential District		Yes	Yes
110084003	0.54	R1	Single-Family Residential District		Yes	Yes
110084029	0.45	R1	Single-Family Residential District		Yes	Yes
110084038	0.43	R1	Single-Family Residential District		Yes	Yes
110084056	0.51	R1	Single-Family Residential District		Yes	Yes
110084057	0.56	R1	Single-Family Residential District		Yes	Yes
110084058	9.21	R1	Single-Family Residential District		Yes	Yes
110084058	9.21	R1	Single-Family Residential District		Yes	Yes
110084058	9.21	R1	Single-Family Residential District		Yes	Yes
110084058	9.21	R1	Single-Family Residential District		Yes	Yes
110084058	9.21	R1	Single-Family Residential District		Yes	Yes
110084059	0.49	R1	Single-Family Residential District		Yes	Yes
110084060	0.10	R1	Single-Family Residential District		Yes	Yes
110084112	1.20	R1	Single-Family Residential District		Yes	Yes
110084113	0.99	R1	Single-Family Residential District		Yes	Yes
110084114	0.87	R1	Single-Family Residential District		Yes	Yes
110084115	0.60	R1	Single-Family Residential District		Yes	Yes
110084121	0.55	R1	Single-Family Residential District		Yes	Yes
110084123	0.39	R1	Single-Family Residential District		Yes	Yes
110084124	0.39	R1	Single-Family Residential District		Yes	Yes
110084125	0.36	R1	Single-Family Residential District		Yes	Yes
110084128	0.36	R1	Single-Family Residential District		Yes	Yes
110084129	0.36	R1	Single-Family Residential District		Yes	Yes
110084131	19.28	R1	Single-Family Residential District		Yes	Yes
110084802	1.03	R1	Single-Family Residential District		Yes	Yes
110126200	0.00	R1	Single-Family Residential District		Yes	Yes
110129700	0.00	R1	Single-Family Residential District		Yes	Yes
110131100	0.00	R1	Single-Family Residential District		Yes	Yes
110144000	0.00	R1	Single-Family Residential District		Yes	Yes
110153700	0.33	R1	Single-Family Residential District		Yes	Yes
110153700	1.02	R1	Single-Family Residential District		Yes	Yes
110133600	0.00	R1	Single-Family Residential District		Yes	Yes
110170300	0.00	R1	Single-Family Residential District		Yes	Yes
110192300	0.00	R1	Single-Family Residential District		Yes	Yes
110203000	0.00	R1	Single-Family Residential District		Yes	Yes
110210000	0.00	R1	- i		Yes	Yes
			Single-Family Residential District			
110245100	0.00	R1	Single-Family Residential District		Yes	Yes
110251800	0.00	R1	Single-Family Residential District		Yes	Yes
110259900	0.00	R1	Single-Family Residential District		Yes	Yes
110274200	0.61	R1	Single-Family Residential District		Yes	Yes
110342100	3.64	R1	Single-Family Residential District		No	Yes

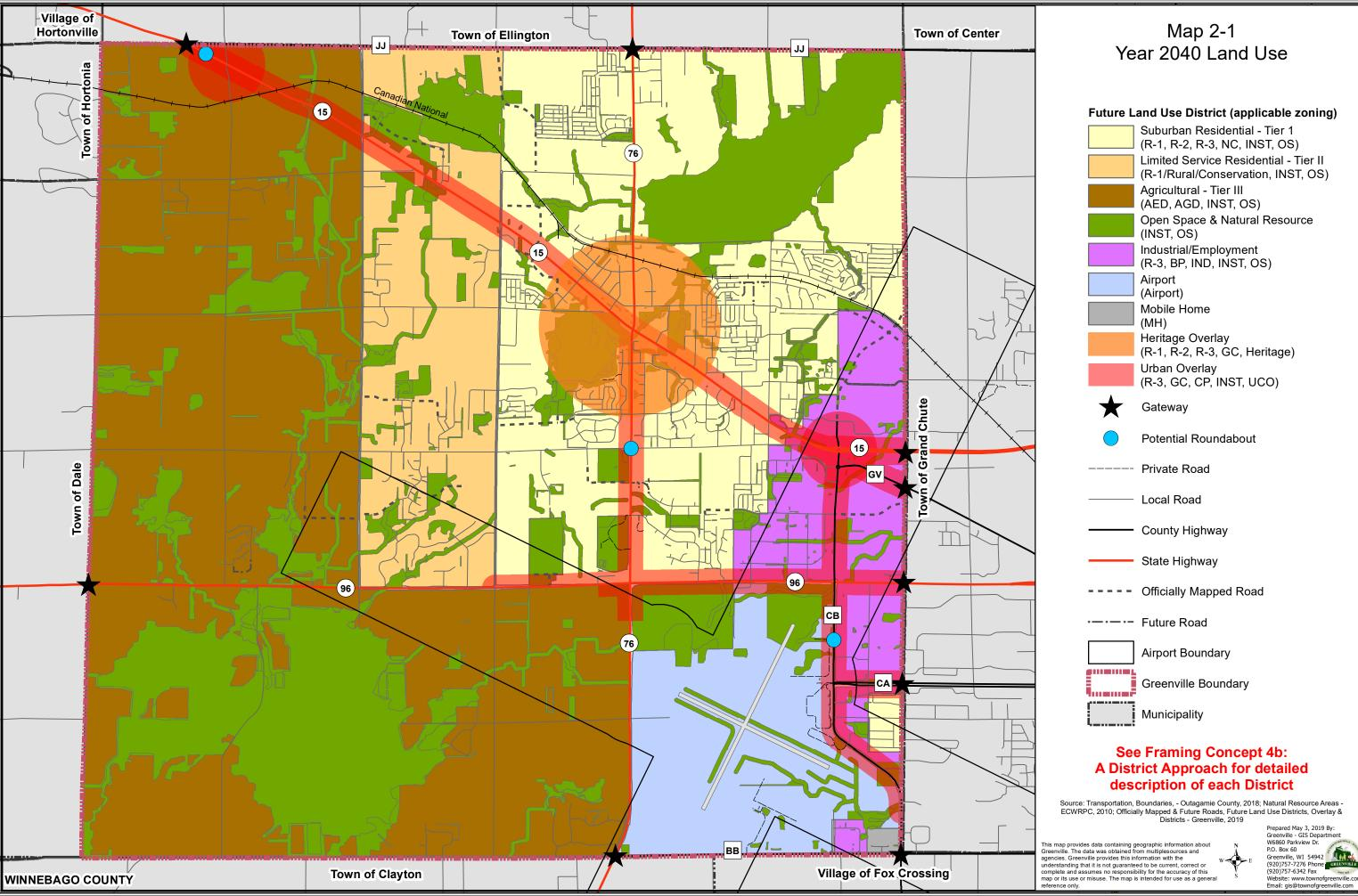
Table 4: Vacant Residential and Non-Residential Parcels with Services

Table 4: Vacant Residential and Non-Residential Parcels with Services							
Parcel ID	Acreage	Zoning Code	Zoning Residential	Non-Residential	Water	Sewer	
110212500	0.60			Non-Residential	Vac	Vaa	
110342500	0.62	R1 R1	Single-Family Residential District		Yes	Yes	
110344300 110347900	0.76 0.63	R1	Single-Family Residential District		Yes Yes	Yes Yes	
			Single-Family Residential District				
110365400	2.30	R1	Single-Family Residential District		Yes	Yes	
110374500	0.38	R1	Single-Family Residential District		Yes	Yes	
110374700	0.38	R1	Single-Family Residential District		Yes	Yes	
110380000	0.47	R1	Single-Family Residential District		Yes	Yes	
110387800	0.76	R1	Single-Family Residential District		Yes	Yes	
110403700	1.00	R1	Single-Family Residential District		Yes	Yes	
110403900	1.00	R1	Single-Family Residential District		Yes	Yes	
110405900	0.33	R1	Single-Family Residential District		Yes	Yes	
110406100	0.82	R1	Single-Family Residential District		Yes	Yes	
110406200	0.56	R1	Single-Family Residential District		Yes	Yes	
110406400	0.61	R1	Single-Family Residential District		Yes	Yes	
110406500	0.78	R1	Single-Family Residential District		Yes	Yes	
110406600	0.66	R1	Single-Family Residential District		Yes	Yes	
110409100	1.79	R1	Single-Family Residential District		Yes	Yes	
110410100	0.76	R1	Single-Family Residential District		Yes	Yes	
110411200	0.55	R1	Single-Family Residential District		Yes	Yes	
110412300	8.55	R1	Single-Family Residential District		Yes	Yes	
110416600	0.60	R1	Single-Family Residential District		Yes	Yes	
110416700	0.64	R1	Single-Family Residential District		Yes	Yes	
110420500	0.47	R1	Single-Family Residential District		Yes	Yes	
110421600	0.58	R1	Single-Family Residential District		Yes	Yes	
110421800	0.41	R1	Single-Family Residential District		Yes	Yes	
110421900	0.38	R1	Single-Family Residential District		Yes	Yes	
110422200	0.63	R1	Single-Family Residential District		Yes	Yes	
110422300	0.70	R1	Single-Family Residential District		Yes	Yes	
110422600	0.41	R1	Single-Family Residential District		Yes	Yes	
110422700	0.40	R1	Single-Family Residential District		Yes	Yes	
110423600	0.46	R1	Single-Family Residential District		Yes	Yes	
110423700	0.46	R1	Single-Family Residential District		Yes	Yes	
110426900	3.95	R1	Single-Family Residential District		Yes	Yes	
110427300	0.70	R1	Single-Family Residential District		Yes	Yes	
110427500	0.56	R1	Single-Family Residential District		Yes	Yes	
110428600	0.62	R1	Single-Family Residential District		Yes	Yes	
110429400	0.56	R1	Single-Family Residential District		Yes	Yes	
110430100	0.69	R1	Single-Family Residential District		Yes	Yes	
110430600	15.90	R1	Single-Family Residential District		Yes	Yes	
110430600	15.90	R1	Single-Family Residential District		Yes	Yes	
110430600	15.90	R1	Single-Family Residential District		Yes	Yes	
110430600	15.90	R1	Single-Family Residential District		Yes	Yes	
	2189.45	R1 Total					
110057402	2.39	R2	Two-Family Residential District		Yes	Yes	
110057403	0.57	R2	Two-Family Residential District		Yes	Yes	
110289600	0.54	R2	Two-Family Residential District		Yes	Yes	
110290200	0.38	R2	Two-Family Residential District		Yes	Yes	
110290400	0.41	R2	Two-Family Residential District		Yes	Yes	
110290600	0.37	R2	Two-Family Residential District		Yes	Yes	
110290700	0.41	R2	Two-Family Residential District		Yes	Yes	
110357100	0.90	R2	Two-Family Residential District		Yes	Yes	
. 10007 100	3.00	1 1/4	. Ito I alling I tooldollitidi Diotilot		. 55	, 00	

Table 4: Vacant Residential and Non-Residential Parcels with Services

Parcel ID	Acreage	Zoning				Sewer
		Zoning Code	Residential	Non-Residential	Water	Sewer
110357300	0.88	R2	Two-Family Residential District		Yes	Yes
110357500	1.04	R2	Two-Family Residential District		Yes	Yes
110363500	1.35	R2	Two-Family Residential District		Yes	Yes
110363700	0.46	R2	Two-Family Residential District		Yes	Yes
110363800	0.40	R2	Two-Family Residential District		Yes	Yes
110364300	9.78	R2	Two-Family Residential District		Yes	Yes
	19.88	R2 Total				
110084130	8.60	R3	Multifamily Residential District		Yes	Yes
110246800	1.33	R3	Multifamily Residential District		Yes	Yes
	9.93	R3 Total				
	3688.54	Grand Total				





EAST CENTRAL WISCONSIN REGIONAL PLANNING COMMISSION

Martin Farrell, Chair Jeff Nooyen, Vice-Chair Eric Fowle, Secretary-Treasurer

COMMISSION MEMBERS

CALUMET COUNTY

Alice Connors Hope Karth Merlin Gentz Rick Jaeckels

FOND DU LAC COUNTY

Martin Farrell Brenda Schneider Brian Kolstad Allen Buechel Charles Hornung

MENOMINEE COUNTY

Ruth Winter Laure Pecore (Jeremy Johnson, Alt.) James Lowey

OUTAGAMIE COUNTY

Thomas Nelson (Kara Homan, Alt.) Daniel Rettler Timothy Hanna Jeff Nooyen Michael Thomas Kevin Sturn

SHAWANO COUNTY

Jerry Erdmann Thomas Kautza Chuck Dallas

WAUPACA COUNTY

Dick Koeppen James Nygaard Brian Smith DuWayne Federwitz

WAUSHARA COUNTY

Donna Kalata Larry Timm Neal Strehlow

WINNEBAGO COUNTY

Mark Harris
Shiloh Ramos
(David Albrecht, Alt.)
Ernie Bellin
Lori Palmeri
Ken Robl
Robert Schmeichel

EX-OFFICIO MEMBERS

Jill Michaelson Ronald McDonald

